Malmesbury Community Area Topic Paper - Cabinet version

	Main sections	
1	Introduction	3
2	Malmesbury Community area	6
3	Settlement boundary review	9
4	Overview of the site selection process	10
5	Outcome of the site selection process for Malmesbury	12
6	Outcome of the Malmesbury Community Area Remainder site selection process	13
7	Conclusions	19
	Appendices	
А	Proposals for revised settlement boundaries	20
В	SHLAA sites considered during the site selection process	34
С	Exclusionary criteria considered at Stage 2a of the site selection process	40
D	Assessment criteria and output from Stage 2a of the site selection process	46
Е	Assessment criteria and output from Stage 2b of the site selection process	59
F	Assessment criteria and output from Stage 3 of the site selection process	71
G	Assessment criteria and output from Stage 4a of the site selection process	79

1. Introduction

Introduction

1.1 Wiltshire Council is preparing a Wiltshire Housing Site Allocations Plan ('the Plan'), which is comprised of a settlement boundary review and housing site allocations. The Plan is supported by a number of documents including Community Area Topic Papers that form the evidence for the Plan. This paper summarises the outcomes of the settlement boundary review and site selection process in relation to the Malmesbury Community Area.

Settlement boundary review

- 1.2 The Council did not review the extent of the boundaries to inform the Wiltshire Core Strategy ('WCS') and instead relied upon the former district local plans. They would instead be reviewed as a part of preparing the Plan⁽¹⁾.
- 1.3 Consequently, the Council has undertaken a comprehensive review of the boundaries to ensure they are up-to-date and adequately reflect changes which have happened since they were first established. The Plan amends settlement boundaries where necessary. It is also the prerogative of local communities to review them through the preparation of neighbourhood plans.

Housing site allocations

1.4 The WCS refers to the role of this plan, in combination with the Chippenham Site Allocations Plan, to help ensure a sufficient choice and supply of suitable sites throughout the Plan period in accordance with national policy and help to compliment neighbourhood planning.

Topic paper structure

- **1.5** Table 1.1 shows the layout of the Malmesbury Community Area Topic Paper (CATP). The sections and appendices will differ between community areas depending upon how far they progress through the site selection process.
- 1.6 The following topic papers explain the methodologies used for the settlement boundary review and the site selection process and should be read alongside this CATP.
 - Topic Paper 1: Settlement Boundary Review Methodology
 - Topic Paper 2: Site Selection Process Methodology

Table 1.1 Layout of the Malmesbury Community Area Topic Paper

#	Section		Appendices
2	Community area	Planning policy context for the Malmesbury Community Area, including an overview of the WCS and, where applicable, any neighbourhood plans that have been made or that are in progress within the community area.	

¹ This Plan does not review the settlement boundary for Chippenham. This has been reviewed by the Chippenham Site Allocations Plan.

4	Settlement boundary review loundaries those settlements where settlement boundaries have been reviewed by the Plan and those where they are considered to have been reviewed by a sufficiently advanced neighbourhood plan. Overview of the site selection longer between settlement boundaries have been reviewed by the Plan and those where they are considered to have been reviewed by a sufficiently advanced neighbourhood plan.		Appendix A contains maps of each settlement showing the revised settlement boundary proposals with tables explaining the changes.	
	process	detail by Topic Paper 2: Site Selection Process Methodology.		
5	Outcome of the site selection process for Malmesbury	Summary of the site selection process for Malmesbury (Stage 1). It outlines the methodology and identifies whether housing site allocations at Malmesbury should be included in the Plan. This section summarises the outcome of the site selection process.	Appendix B contains maps of each settlement showing SHLAA sites considered during the site selection process. They show whether sites have been identified for allocation or at	
6	Outcome of the Malmesbury Community Area Remainder site selection process	Summary of the Malmesbury Community Area Remainder site selection process (Stage 1 to 4a). It outlines the methodology and identifies whether housing site allocations for the community area remainder should be included in the Plan. This section summarises the outcome of the site selection process and provides justification for the Plan's proposed allocations.	which stage they have been removed from the site selection process. Appendix C contains maps of each settlement showing the exclusionary assessment criteria considered at Stage 2a of the site selection process. Appendix D contains the assessment criteria and output from Stage 2a of the site selection process. Appendix E contains the assessment criteria and output from Stage 2b of the site selection process. Appendix F contains the assessment criteria and output summary from Stage 3 of the site selection process. Appendix G contains the assessment criteria and output summary from Stage 3 of the site selection process.	

7	Conclusions	Summary of the process, listing the sites that have been identified as proposed allocations in the Plan and settlements where the	
		boundaries have been reviewed.	

2. Malmesbury Community area

Context

- 2.1 The WCS provides the context for the Plan in relation to the Malmesbury Community Area. Core Policies 1 (Settlement Strategy) and 13 (Malmesbury Area Strategy) set out:
 - the settlement hierarchy for sustainable development in the Malmesbury Community Area, and
 - associated indicative housing requirements.
- 2.2 Core Policy 13 sets out that approximately 1,395 new homes will be provided of which about 885 should occur at the Market Town of Malmesbury. Approximately 510 homes will be provided in the rest of the community area over the Plan period 2006 to 2026. This reflects the settlement strategy set out in Core Policy 1 and the role and function of settlements in the Malmesbury Area Strategy. It indicates how much growth should be provided here to ensure the delivery of the overall housing requirement for the Housing Market Area ('HMA').

Settlement strategy

2.3 The settlements listed in *Table 2.1* below fall within the Malmesbury Community Area.

Table 2.1 Settlement Strategy in the Malmesbury Community Area

Market Town	Malmesbury
Large Villages	Ashton Keynes, Crudwell, Great Somerford, Oaksey and Sherston
Small Villages	Brinkworth, Charlton, Corston, Dauntsey, Lea, Luckington, Milbourne, Minety and Upper Minety

Issues and considerations

- 2.4 Core Policy 13 and the supporting text (paragraph 5.73) of the WCS identify specific issues to be addressed in planning for the Malmesbury Community Area, including:
 - providing appropriate levels of housing in the town. Malmesbury has a high quality historic environment with few opportunities to bring forward new affordable homes on previously developed land. It is possible that a greenfield site may need to be identified to provide for housing need in the community area and enable the local economic base to diversify. Such opportunities should be identified through a community-led neighbourhood plan or in accordance with Core Policy 2
 - future development will be carefully managed to ensure the high quality built environment, including the important historic assets, such as Malmesbury Abbey and Conservation Area, are protected. Future development should be of high quality design and well integrated with the existing built form and landscape setting of the town, including using local materials where appropriate

- all development within the Community Area must conserve the designated landscape of the Cotswold Area of Outstanding Natural Beauty and its setting, and where possible enhance its locally distinctive characteristics
- The Cotswold Water Park is a changing landscape and expanding recreational resource for the county and its visitors. Development in the Cotswold Water Park should contribute towards the objectives of the Vision and Implementation Plan⁽²⁾ for the area
- 2.5 The Wiltshire Infrastructure Delivery Plan ('the IDP')⁽³⁾ identifies specific essential infrastructure requirements that will need to be addressed in planning for the community area, including.
 - extension of existing primary schools to provide additional places
 - expansion of existing secondary school to provide additional places
 - provision of additional nursery school places
 - development of a community campus, involving the co-location of local facilities run by the community
 - support development of local primary care health facilities
- 2.6 However, neither the WCS or the IDP identify insurmountable issues to the extent that they would restrict the delivery of the level of housing proposed over the Plan period.

Housing requirements

2.7 The housing requirements for Malmesbury Community Area are set out in *Table 2.2* below. The table shows the overall housing requirement for the community area over the Plan period 2006-2026. In addition, it shows the number of dwellings that have already been delivered and those that are planned. This leaves an 'indicative residual requirement' of homes yet to be delivered during the remainder of the Plan period.

Table 2.2 Housing requirements for Malmesbury Community Area at April 2017⁽⁴⁾

Area	Indicative requirement 2006-2026	Completions 2006-2017	Developable commitments 2017-2026	Indicative residual requirement
Malmesbury	885	560	455	0
Malmesbury CA Remainder	510	336	104	70
Malmesbury CA	1,395	896	559	70

Neighbourhood planning

2.8 Neighbourhood plans can also allocate sites for housing and review settlement boundaries. The progress of a neighbourhood plan and the level of housing it is proposing to allocate help determine which settlements to consider through the site selection process. Likewise, the settlement boundary review will not look at settlements that are considered to have had their settlement boundaries reviewed by a sufficiently advanced neighbourhood plan.

² Cotswold Water Park Vision and Implementation Plan, available at: http://www.waterpark.org/resources-documents/

³ Wiltshire Council (December 2016). Wiltshire Infrastructure Delivery Plan 3 2011-2026. Appendix 1: Malmesbury Community Area.

Wiltshire Council (June 2017). Topic Paper 3 Housing Land Supply

Malmesbury Community Area has one made neighbourhood plan and four in preparation. *Table 2.3* below shows the stage of the neighbourhood planning process reached by these plans. If a neighbourhood plan is sufficiently advanced, having at least submitted a draft neighbourhood plan to the Council for a Regulation 16 Consultation, then this includes information on whether it is allocating housing and reviewing settlement boundaries. For a full explanation of the neighbourhood planning process and the latest position on individual plans, see the neighbourhood planning pages on the Council website ⁽⁵⁾.

Table 2.3 Status of neighbourhood plans in Malmesbury Community Area at April 2017

Plan Area/ name of NDP	Stage Reached	Is it allocating housing, if so, how much?	Is it reviewing the current settlement boundaries?
Malmesbury	Made Plan (Feb 2015)	Allocations for provision of approx. 270 dwellings.	No
Ashton Keynes	Made Plan (May 2017)	The NP allocates land for 11 new dwellings.	No
Great Somerford	Examination (Mar 2017)	The draft NP allocates land for 35 new dwellings.	Yes
Oaksey	Area Designation (Apr 2016)	Unknown at this stage	Unknown at this stage
Sherston	Area Designation (Feb 2012)	Unknown at this stage	Unknown at this stage

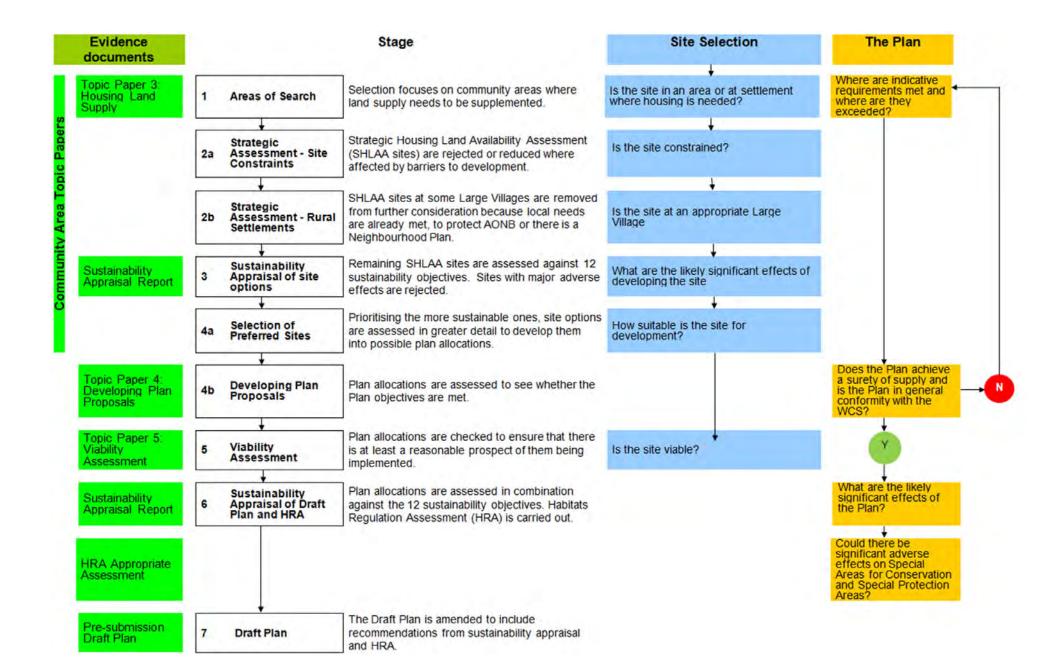
Wiltshire Council. (2017). Neighbourhood Planning Latest Progress. Available: http://www.wiltshire.gov.uk/planning-neighbourhood-latest-news. Last accessed April 2017.

3. Settlement boundary review

- 3.1 The Plan also proposes amendments to the settlement boundaries, as defined in the WCS, of the following settlements within the Malmesbury Community Area:
 - Malmesbury
 - Ashton Keynes
 - Crudwell
 - Oaksey, and
 - Sherston
- **3.2 Appendix A** contains maps showing the proposed amendments to these settlement boundaries and tables setting out the justification behind these amendments. The methodology used in the settlement boundary review is set out in *Topic Paper 1: Settlement Boundary Review Methodology Paper* (6).
- 3.3 Great Somerford is considered to have had its settlement boundary reviewed through a sufficiently advanced neighbourhood planning process. Therefore, the settlement boundary review excludes this settlement from further consideration.

4. Overview of the site selection process

1.1	Figure 4.1 provides a simple overview of the site selection process, which is explained fully in <i>Topic Paper 2: Site Selection Process Methodology</i> ⁽⁷⁾ .
7 Wilt	shire Council (June 2017). Topic Paper 2: Site Selection Process Methodology.



5. Outcome of the site selection process for Malmesbury

Overview

- This section summarises the outcome of the site selection process for the Market Town of Malmesbury. It follows the methodology outlined in Section Four and is covered in more detail by *Topic Paper 2: Site Selection Process Methodology* (8).
- 5.2 The decisions taken after each stage of the process for Malmesbury, along with the reasons for these decisions, are summarised below.

Stage 1: Identifying broad 'areas of search'

- The purpose of Stage 1 is to establish where housing site allocations may be needed during the rest of the Plan period. To do this, Stage 1 reviews the indicative residual requirement outstanding for Malmesbury. Generally, the areas with an outstanding requirement to be met form the broad 'areas of search', which are then progressed for further assessment through Stage 2.
- Table 2.2 demonstrates that the indicative residual requirement for Malmesbury to be delivered during the Plan period has been met. This includes the allocation in the recently made neighbourhood plan for Malmesbury.
- Therefore, the Plan will not need to allocate additional land to help meet an indicative residual requirement. It is proposed that housing sites will not be identified for allocation at the Market Town of Malmesbury and the site selection process ends after Stage 1.

8

6. Outcome of the Malmesbury Community Area Remainder site selection process

Overview

- 6.1 This section summarises the outcome of the site selection process for the Malmesbury Community Area Remainder. It follows the methodology outlined in Section Four and is covered in more detail by *Topic Paper 2: Site Selection Process Methodology Paper* (9).
- The decisions taken after each stage of the process for the Malmesbury Community Area Remainder, along with the reasons for these decisions, are summarised below.

Stage 1: Identifying broad 'areas of search'

- The purpose of Stage 1 is to establish where housing site allocations may be needed during the rest of the Plan period. To do this, Stage 1 reviews the indicative housing requirements and indicative residual requirement outstanding for Malmesbury community area remainder. Generally, it is the areas with an outstanding requirement to be met that form the broad 'areas of search', which are then progressed for further assessment through Stage 2.
- 6.4 Table 2.2 demonstrates an indicative residual requirement of 70 dwellings for the Malmesbury Community Area Remainder to be delivered during the Plan period.
- Therefore, the Plan will need to consider the need to allocate additional land to help meet the indicative residual requirement. The site selection process for the Malmesbury Community Area Remainder progresses to Stage 2a.

Stage 2a: Strategic assessment of exclusionary criteria

- The purpose of Stage 2a is to undertake further consideration of potential sites for assessment in the Malmesbury Community Area Remainder. Strategic Housing Land Availability Assessment (SHLAA) sites at the Large Villages are assessed against a range of exclusionary criteria. They are removed or reduced in capacity where affected by barriers to development, such as heritage and wildlife designations and flood plain, or because the site is already a commitment for development or located in the built up area.
- Only SHLAA sites in the immediate surrounds of settlements are considered through the Stage 2a strategic assessment. Sites within the open countryside or at Small Villages (i.e. not located at Large Villages, Local Service Centres, Market Towns or Principal Settlements) are not considered as potential housing allocation sites and, therefore, removed from further consideration (10).
- 6.8 Table 6.1 below lists SHLAA sites removed prior to the Stage 2a assessment on this basis.

Table 6.1 SHLAA sites removed prior to Stage 2a for being in the open countryside or at a Small Village

Area of search	SHLAA sites in the open countryside or at a Small Village	
Malmesbury CA Remainder	38, 63, 64, 141, 146, 166, 483, 484, 605, 651, 655, 716, 1115, 1118, 2006, 2009, 2029, 2035, 3011, 3012, 3015, 3016, 3020, 3021, 3022, 3140, 3158, 3166, 3178, 3190, 3220, 3392, 3419, 3428, 3434, 3482	

⁹ Wiltshire Council (June 2017). Topic Paper 2: Site Selection Process Methodology

¹⁰ Wiltshire Council (September 2011). Strategic Housing Land Availability Assessment (SHLAA) Methodology

- **Appendix B** contains maps of the Large Villages within the Malmesbury Community Area, showing SHLAA sites considered during the site selection process. **Appendix C** contains maps showing the exclusionary criteria, while **Appendix D** contains the assessment criteria and output from Stage 2a, including reasons why individual sites have been removed.
- *Table 6.2* below summarises the output from the Stage 2a strategic assessment for Large Villages in the Malmesbury Community Area Remainder.

Table 6.2 SHLAA sites considered at Stage 2a in the Malmesbury Community Area Remainder

Settlement	SHLAA sites removed due to application of exclusionary criteria (Stage 2a)	SHLAA sites taken forward to the next stage (2b)
Ashton Keynes	151, 614a, 614b, 722, 1105, 3119, 3511	702
Crudwell	None	3233
Great Somerford	511, 1117, 2053	794, 795, 3017
Oaksey	684, 3346, 3347, 3348, 3349, 3350	3128
Sherston	92, 93, 94, 96, 107, 509, 653a, 3206	653b, 3425, 3178

- Therefore, the outcome of the Stage 2a assessment for the Malmesbury Community Area Remainder illustrates the availability of land at the following Large Villages:
 - Ashton Keynes
 - Crudwell
 - Great Somerford
 - Oaksey, and
 - Sherston

Stage 2b: Identifying requirement for growth in Large Villages

- 6.12 In order to deliver sustainable growth, site allocations may not be necessary at all of these Large Villages. The purpose of Stage 2b is to establish whether any should be removed from the 'area of search'. As such, Stage 2b performs a comparative analysis of Large Villages within the Community Area Remainder. If any are removed, sites in and around these Large Villages would be removed and not taken forward to the next stage.
- **Appendix E** contains the assessment criteria and output from Stage 2b of the site selection process. *Table 6.3* below summarises the Stage 2b assessment for the Large Villages within the Malmesbury Community Area Remainder (CAR), showing those that have been removed and not taken forward to the next stage.

Table 6.3 Summary of the Stage 2b Assessment of Large Villages in the Malmesbury Community Area Remainder

Large Village	Justification for not taking forward to the next stage	
Ashton Keynes	Made neighbourhood planning process that allocates housing	
Great Somerford	Sufficiently advanced neighbourhood planning process that allocates housing	
Sherston	 Only Large Village in Malmesbury CAR constrained by the AONB Primary school full and not capable of expansion 	

- 6.14 Therefore, only sites in the Large Villages of Crudwell and Oaksey, which have not been removed due to the application of exclusionary criteria at Stage 2a, have been taken forward to the next stage of the site selection process (Stage 3).
- **6.15** Appendix B highlights SHLAA sites removed after Stage 2 of the site selection process.

Stage 3: Sustainability Appraisal of remaining SHLAA sites

- After this high level assessment, remaining potential sites have been assessed using Sustainability Appraisal (SA). The SA framework contains 12 objectives that cover the likely environmental, social and economic effects of development. The performance of each site has been assessed against each of the objectives using a consistent set of decision-aiding questions. Each option was then scored under each objective based on a generic assessment scale from major positive to a major adverse effect⁽¹¹⁾.
- **6.17 Appendix F** contains the assessment criteria and a summary of the output from Stage 3 of the site selection process for the Malmesbury Community Area Remainder. Detailed assessments of individual sites are included within the Sustainability Appraisal Report ⁽¹²⁾.
- 6.18 Potential sites are rejected where the appraisal concludes development would result in one or more major adverse effects. The remaining potential sites in each area or settlement are compared in terms of the balance of their sustainability benefits versus adverse effects. The appraisal therefore suggests potential sites that are 'more sustainable' or 'less sustainable', as shown in *Table 6.4*.

Table 6.4 SHLAA sites considered at Stage 3 in the Malmesbury Community Area Remainder

SHLAA ref	Site name	Outcome after Stage 3	
Crudwell			
Site 3223	Ridgeway Farm	More Sustainable	
Oaksey			
Site 3128	Land off Wick Road	More Sustainable	

Sites rejected after Stage 3

6.19 There were no sites rejected after Stage 3.

Sites taken forward

6.20 Table 6.5 below shows sites taken forward to the next stage of the site selection process.

Table 6.5 SHLAA sites taken forward after Stage 3 in the Malmesbury Community Area Remainder

SHLAA ref	Site name
Crudwell	
Site 3223	Ridgeway Farm
Oaksey	

¹¹ Wiltshire Council (June 2017). Sustainability Appraisal.

¹² Wiltshire Council (June 2017). Sustainability Appraisal.

SHLAA ref	Site name
Site 3128	Wick Road

6.21 Appendix B highlights SHLAA sites removed after Stage 3 of the site selection process.

Stage 4a: Selection of preferred sites

- The purpose of this stage, which involves five steps, is to select those SHLAA sites that can be site allocations. The 'more sustainable' sites (site options), resulting from the assessment in Stage 3, are individually assessed in more detail for suitability and fit with area strategy (steps 1-4). The conclusion selects preferred sites (step 5)⁽¹³⁾.
- **Appendix G** contains the assessment criteria and output from Stage 4a of the site selection process. This includes a maximum dwelling capacity for the preferred sites identified for allocation, as well as identifying particular considerations connected to each site that should be referred to by the Plan.
- 6.24 Table 6.6 below shows the site options considered at Stage 4a.

Table 6.6 Site options considered at Stage 4a in the Malmesbury Community Area Remainder

SHLAA ref	Site name	SHLAA capacity
Crudwell		
Site 3233	Ridgeway Farm	70
Oaksey		
Site 3128	Wick Road	11
TOTALS		81

Sites removed after Stage 4a

6.25 Table 6.7 below shows the site options removed after Stage 4a.

Table 6.7 Sites options removed after Stage 4a in the Malmesbury Community Area Remainder

SHLAA ref	Site name	Reasons why site removed after Stage 4a
Oaksey		
Site 3128	Wick Road	 It is considered that the overall site capacity would need to be substantially reduced in order to preserve the significance of the character of the conservation area and listed buildings and their setting. Development of the site to any extent would be contingent upon securing third party land for access/egress. Nonetheless, the creation of a safe and effective means of access/egress would likely be problematic.

¹³ Wiltshire Council (June 2017). Topic Paper 2: Site Selection Process Methodology

Preferred sites

6.26 Table 6.8 below shows the preferred sites identified for allocation and the revised capacity following the consideration of necessary mitigation measures and the need to reduce the net developable area..

Table 6.8 Preferred sites identified for allocation in the Malmesbury Community Area Remainder.

SHLAA ref	Site name		Capacity after mitigation
Crudwell			
Site 3233	Ridgeway Farm		40
	,	TOTAL:	40

Therefore, one available, achievable and deliverable site is identified for allocation in Crudwell.

The following paragraph sets out the justification for its allocation.

Site 3233 - Ridgeway Farm, Crudwell

TE BOURT LANCE

Figure 6.1 Site 3233 - Ridgeway Farm, Crudwell

The site would deliver a significant, but nonetheless acceptable level of growth when considered within the context of the indicative housing requirements for the Community Area remainder. A development of approximately 40 dwellings (in addition to the 10 already permitted) would deliver significant benefits to the village and local area, including: affordable housing; and ability to secure additional capacity at the local primary school. All potential adverse effects are considered capable of successful mitigation.

© Crown copyright and database rights 2017 Ordnance Survey 100049050

6.29	Appendix B highlights the SHLAA site removed after Stage 4a of the site selection process and the preferred site identified for allocation.	

7. Conclusions

Malmesbury

7.1 The indicative residual requirement at Malmesbury to be delivered during the Plan period has been met in part due to the allocation of housing through the made Malmesbury Neighbourhood Plan. Therefore, the Plan will not need to allocate additional land to help meet an indicative residual requirement. It is proposed that housing sites will not be identified for allocation at Malmesbury and the site selection process ends after Stage 1.

Malmesbury Community Area Remainder

7.2 There is an indicative residual housing requirement of 70 dwellings in the Malmesbury Community Area Remainder. *Table 7.1* below shows the preferred site that has been identified for allocation, which will take a significant contribution towards the residual requirement.

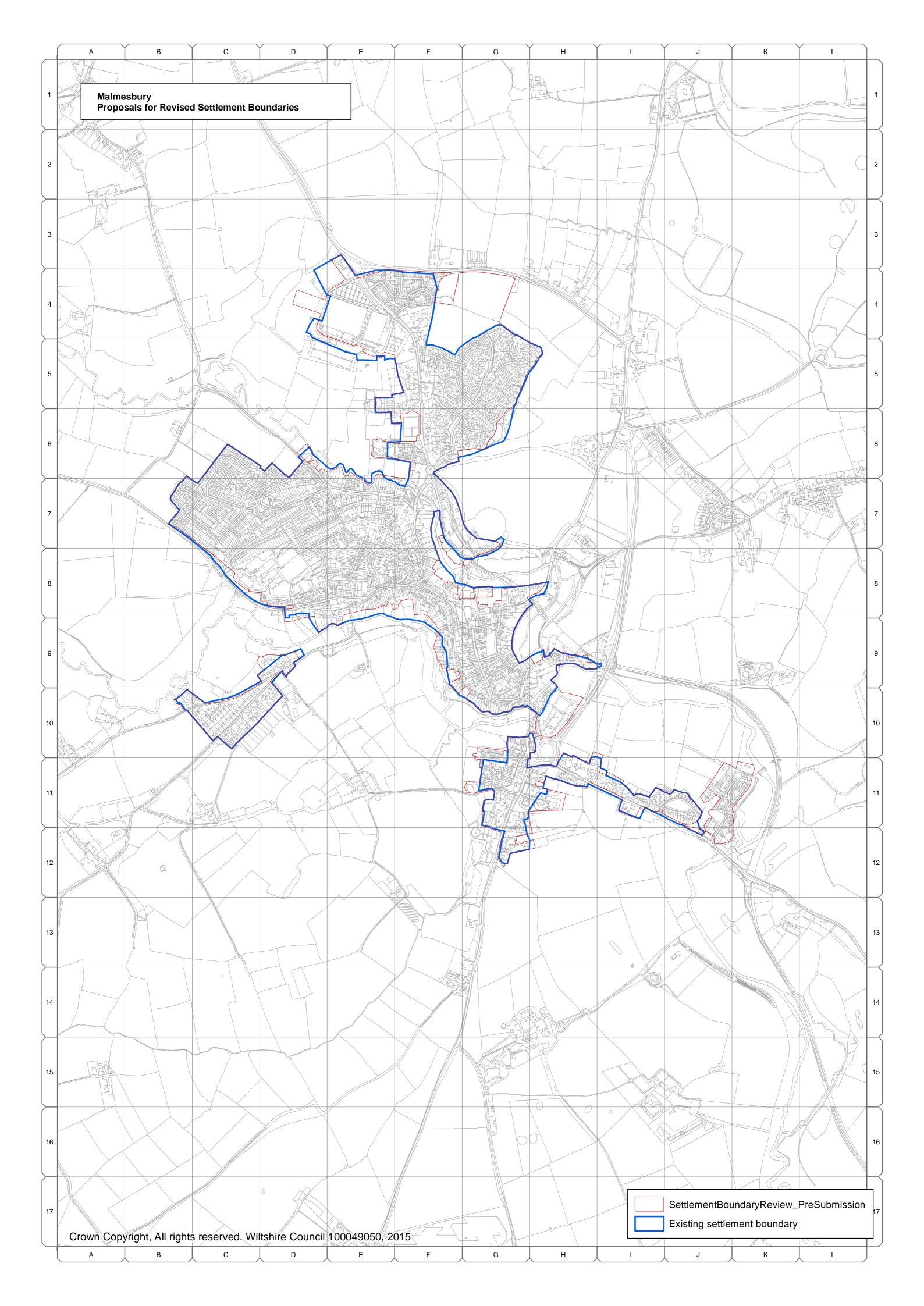
Table 7.1 Preferred site identified for allocation in the Malmesbury Community Area Remainder.

SHLAA ref	Site name	Capacity
Crudwell		
Site 3233	Ridgeway Farm	40
	TOTAL:	40

Settlement Boundary Review

- 7.3 The Plan has reviewed the settlement boundaries of the following settlements in the Malmesbury Community Area:
 - Malmesbury
 - Ashton Keynes
 - Crudwell
 - Oaksey, and
 - Sherston
- **7.4** Great Somerford is considered to have had its settlement boundary reviewed through a sufficiently advanced neighbourhood planning process. Therefore, the settlement boundary review excludes this settlement from further consideration.

Appendix A: Proposals for revised settlement boundaries		



Malmesbury

A.1 The preceding map of Malmesbury illustrates both the existing settlement boundary and the proposed revised settlement boundary. *Table A.1* below explains why each of the proposed amendments were made to the existing settlement boundary, in line with the settlement boundary review methodology⁽¹⁴⁾. The grid reference numbers are those used on the map overleaf.

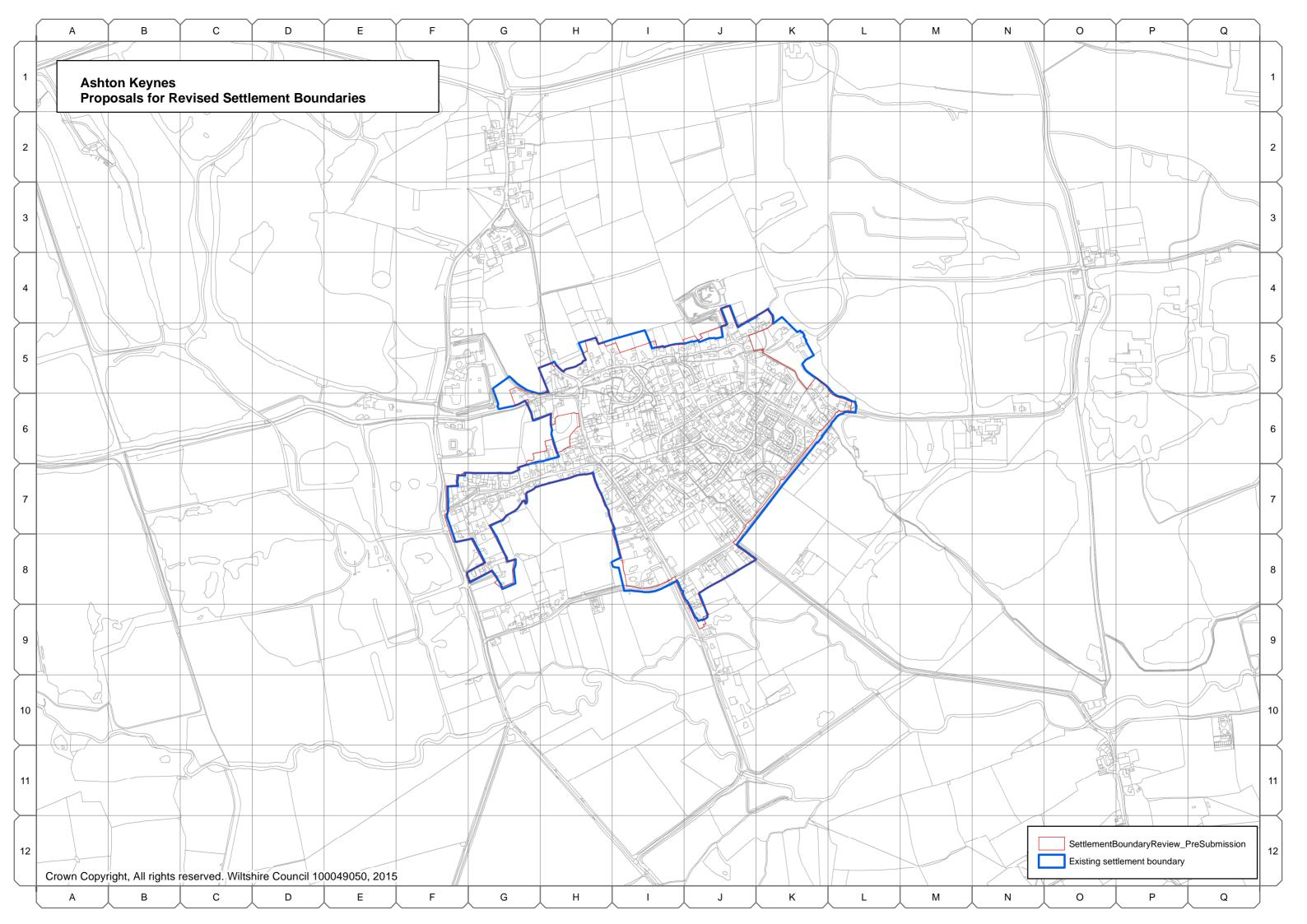
Table A.1 Proposed Amendments to Malmesbury Settlement Boundary

Map Grid Reference ⁽¹⁵⁾	Proposed Amendment
C10	Amend boundary to follow but not include clearly defined physical features - the road.
C9, D9	Amend boundary to include built residential development physically related to the settlement and to exclude curtilage of property that relates more closely to open countryside.
H11	Amend boundary to include built development physically related to the settlement.
H11, I11	Amend boundary to follow but not include clearly defined physical features - the road, to include curtilages of properties that relate more closely to the built settlement and to exclude curtilage that relates more closely to the countryside.
J12, J11, K12, K11	Amend boundary to include area of built residential development physically related to the settlement.
I11, I10	Amend boundary to include curtilages of properties that physically relate to the built form of the settlement and to exclude area that relates more closely to the countryside.
H10	Amend boundary to include built employment development physically related to the settlement.
G10	Amend boundary to include built residential development physically relating to the built form of the settlement.
G11, G12	Amend boundary to include built residential development physically relating to the built form of the settlement.
Н9	Amend boundary to include built residential development physically related to the settlement and to exclude recreational / amenity space at the edge of the settlement.
H8	Amend boundary to follow but not include clearly defined physical features - the road.
G8	Amend boundary to exclude curtilages of properties with the capacity to substantially extend the built form of the settlement.
F8	Amend boundary to exclude area of land physically related to the countryside.

¹⁴ Wiltshire Council (June 2017). Topic Paper 1: Settlement Boundary Review Methodology

Text in brackets denotes location within grid square, to aid reader, e.g. (N) - 'north'; (S) - 'south'; (C) - 'centre'.

F8 (N), F7	Amend boundary to include area more closely related to the built form of the settlement.
G7	Amend boundary to follow but not include clearly defined physical features - the road.
G6	Amend boundary to exclude area of land more closely related to the countryside.
F4	Amend boundary to include area of built residential development physically related to the built form of the settlement.
E3, E4	Amend boundary to exclude area of land more closely related to the countryside.
E5, D4	Amend boundary to exclude area more closely related to the countryside.
D4	Amend boundary to include built employment development physically related to the settlement.
E6	Amend boundary to include built community facility development physically related to the built form of the settlement.
D6, E6, F7	Amend boundary to follow curtilages of properties on the settlement side of the river and to include built development physically related to the settlement.
B7, C8, D8	Amend boundary to follow but not include clearly defined physical features - the road.
E8, F8	Amend boundary to exclude curtilages of properties that more closely relate to the countryside than to the built form of the settlement.
F9, G10	Amend boundary to exclude area of land more closely related to the countryside and to include curtilages of properties closely related to the built form of the settlement.
F6	Amend boundary to exclude recreational / amenity space at the edge of the settlement.
G4, F4, H5	Amend boundary to include built and commenced residential development physically related to the settlement.



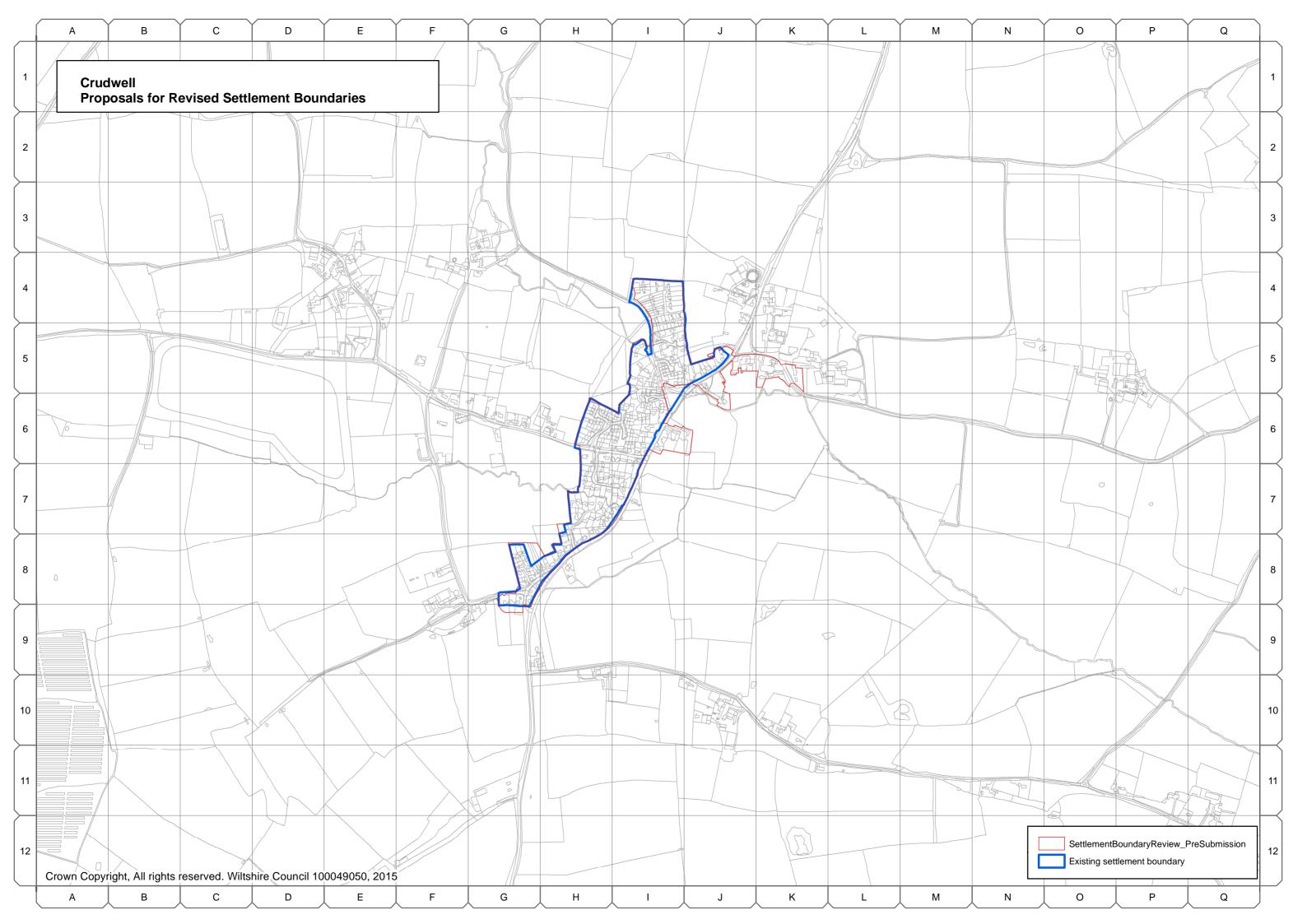
Ashton Keynes

A.2 The preceding map of Ashton Keynes illustrates both the existing settlement boundary and the proposed revised settlement boundary. *Table A.2* below explains why each of the proposed amendments were made to the existing settlement boundary, in line with the settlement boundary review methodology⁽¹⁶⁾. The grid reference numbers are those used on the map overleaf.

Table A.2 Proposed Amendments to Ashton Keynes Settlement Boundary

Map Grid Reference Text in brackets denotes location within grid square, to aid reader, e.g. (N) - 'north'; (S) - 'south'; (C) - 'centre'.	Proposed Amendment
K5	Amend boundary to remove employment development and isolated development at the edge of the large village.
L6 (N)	Amendment to follow clearly defined physical features – property boundaries.
L6, K6, K7, J7, K8	Amendment to boundary to follow but not include clearly defined physical feature – the road.
J9	Amendment to follow clearly defined physical features – property boundaries.
18	Remove curtilage of property with the capacity to extend the built form of the settlement and that relates more closely to the countryside.
G8	Slight amendment to boundary line to follow the curtilage of properties, correcting inaccuracies in previous line.
G6, H6 (SW)	Extension of boundary to take into account built community facilities that are physically related to the settlement.
H6	Remove curtilage of property with the capacity to extend the built form of the settlement and that relates more closely to the countryside.
G5, G6	Remove curtilage of property with the capacity to extend the built form of the settlement and that relates more closely to the countryside.
H5	Amend boundary to exclude land that relates more closely to the countryside.
15	Amend boundary to exclude curtilages of properties with the capacity to extend the built form of the settlement and to include a building that relates more closely to the built area.

J5	Amend boundary to include curtilages of properties that are physically related to the built form of the settlement and have limited capacity to extend the built form of the settlement.
	exteria the ball form of the settlement.



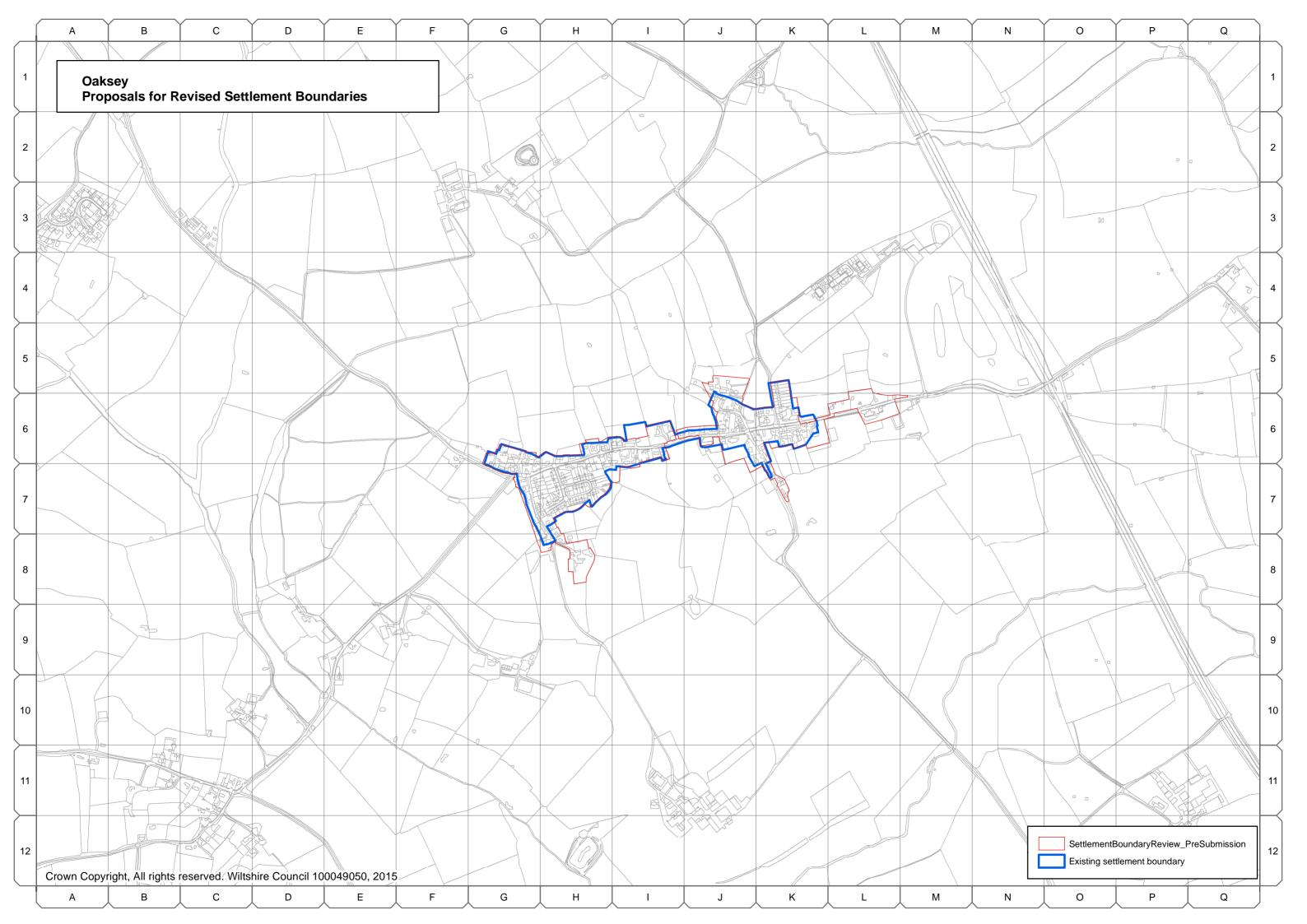
Crudwell

A.3 The preceding map of Crudwell illustrates both the existing settlement boundary and the proposed revised settlement boundary. *Table A.3* below explains why each of the proposed amendments were made to the existing settlement boundary, in line with the settlement boundary review methodology⁽¹⁷⁾. The grid reference numbers are those used on the map overleaf.

Table A.3 Proposed Amendments to Crudwell Settlement Boundary

Map Grid Reference	Proposed Amendment
I6, J6	Amend boundary to include built residential development which is physically related to the settlement and the curtilage of a property that relates more to the built environment (e.g. a garden) and/ or has limited capacity to extend the built form of the settlement.
15, 16	Amend boundary to exclude area more closely relating to the open countryside and with the capacity to substantially extend the built form of the settlement.
J5, J6	Amend boundary to include built residential development which is physically related to the settlement and the curtilage of a property that relates more to the built environment (e.g. a garden) and/ or has limited capacity to extend the built form of the settlement.
J5, K5	Amend boundary to include built residential and community facility (school) development which is physically related to the settlement and the curtilage of a property that relates more to the built environment (e.g. a garden) and/ or has limited capacity to extend the built form of the settlement.
G9	Amend boundary to include the curtilage of a property that relates more to the built environment (e.g. a garden) and/ or has limited capacity to extend the built form of the settlement.
G8	Amend boundary to include curtilages of properties physically related to the settlement.
H7, H8	Amend boundary to include built residential development which is physically related to the settlement and the curtilage of a property that relates more to the built environment (e.g. a garden) and/ or has limited capacity to extend the built form of the settlement.
H6	Amendment to boundary to follow but not include clearly defined physical feature – the road.
15	Amend boundary to include built residential development which is physically related to the settlement and the curtilage of a property that relates more to the built environment (e.g. a garden) and/ or has limited capacity to extend the built form of the settlement.
15, 14	Amendment to boundary to follow but not include clearly defined physical feature – the road.

¹⁷ Wiltshire Council (June 2017). Topic Paper 1: Settlement Boundary Review Methodology



Oaksey

A.4 The preceding map of Oaksey illustrates both the existing settlement boundary and the proposed revised settlement boundary. *Table A.4* below explains why each of the proposed amendments were made to the existing settlement boundary, in line with the settlement boundary review methodology⁽¹⁸⁾. The grid reference numbers are those used on the map overleaf.

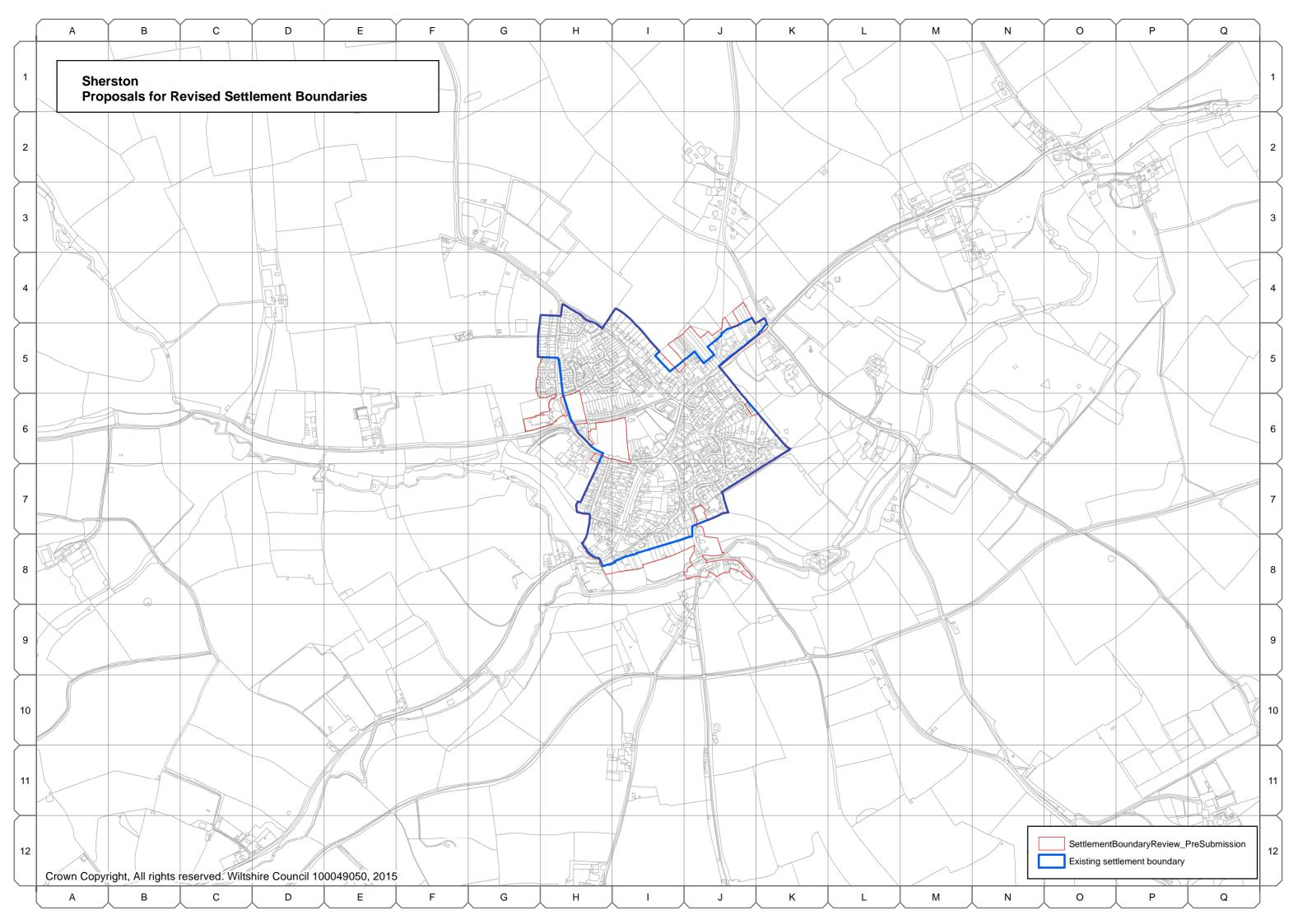
Table A.4 Proposed Amendments to Oaksey Settlement Boundary

Map Grid Reference ⁽¹⁹⁾	Proposed Amendment
G7, H8	Amend the boundary to follow but not include clearly defined physical features, i.e. hedgerow.
H8	Amend boundary to include residential development that is physically related to the settlement.
H7, H8	Amend boundary to include residential development that is physically related to the settlement and relates more to the built environment (e.g. a garden) and/ or has limited capacity to extend the built form of the settlement.
17	Amend boundary to include the curtilage of a property that relates more to the built environment (e.g. a garden) and/ or has limited capacity to extend the built form of the settlement.
16, 17	Amend the boundary to follow but not include clearly defined physical features, i.e. hedgerow, and to remove area of land more closely related to the countryside.
I6, J6	Amendment to boundary to follow but not include clearly defined physical feature – the road.
J6, J7, K7	Amend the boundary to follow but not include clearly defined physical features, i.e. hedgerow.
K7	Amend boundary to include residential development that is physically related to the settlement.
K6 (W)	Amend boundary to include the curtilage of a property that relates more to the built environment (e.g. a garden) and/ or has limited capacity to extend the built form of the settlement.
K6, L5, L6, M6	Amend boundary to include residential development that is physically related to the settlement.
K6 (N)	Amend boundary to include the curtilage of a property that relates more to the built environment (e.g. a garden) and/ or has limited capacity to extend the built form of the settlement.
J5, J6	Amend boundary to include residential and employment development (i.e. farm buildings) that is physically related to the settlement.

¹⁸ Wiltshire Council (June 2017). Topic Paper 1: Settlement Boundary Review Methodology

¹⁹ Text in brackets denotes location within grid square, to aid reader, e.g. (N) - 'north'; (S) - 'south'; (C) - 'centre'.

J6	Amend the boundary to follow but not include clearly defined physical features, i.e. road, hedgerow, and to include built community facility development physically related to the settlement.
16	Amend boundary to exclude area more closely related to the open countryside.
H6	Amend the boundary to follow but not include clearly defined physical features, i.e. hedgerow.



Sherston

A.5 The preceding map of Sherston illustrates both the existing settlement boundary and the proposed revised settlement boundary. *Table A.5* below explains why each of the proposed amendments were made to the existing settlement boundary, in line with the settlement boundary review methodology⁽²⁰⁾. The grid reference numbers are those used on the map overleaf.

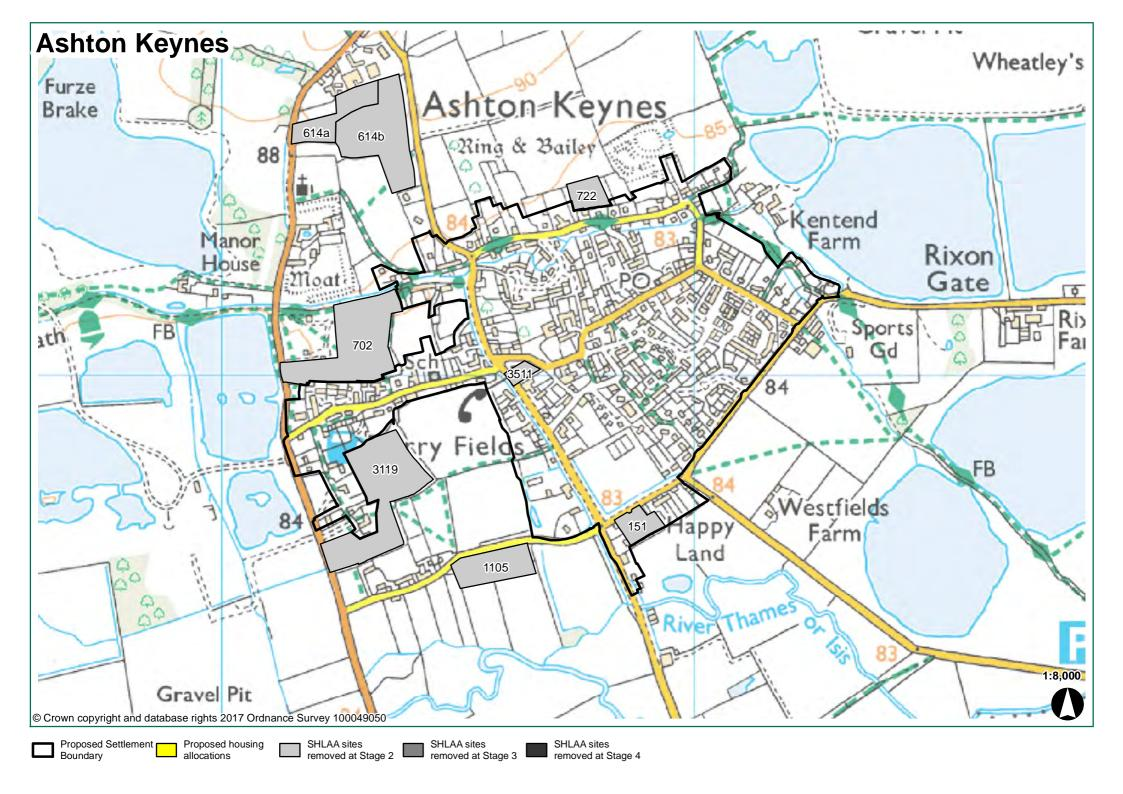
Table A.5 Proposed Amendments to Sherston Settlement Boundary

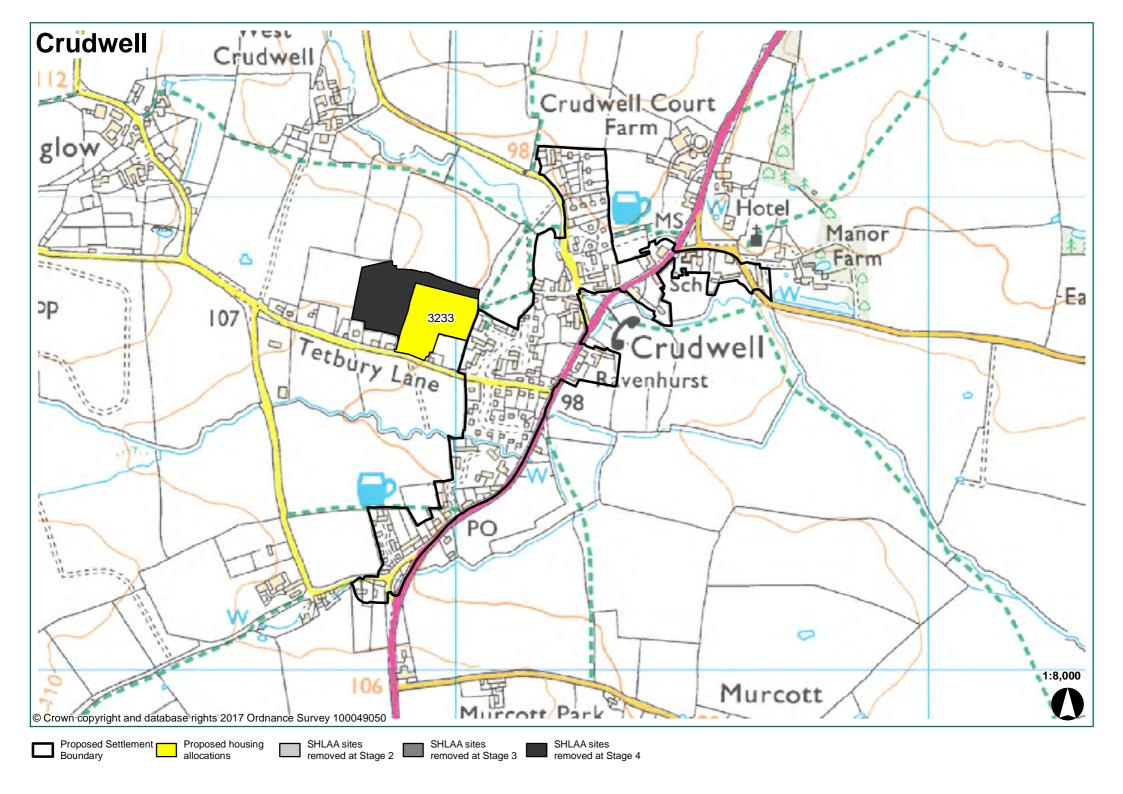
Map Grid Reference ⁽²¹⁾	Proposed Amendment
I6, H6	Amend boundary to exclude recreational space with the capacity to substantially extend the built form of the settlement.
H6	Amend boundary to exclude recreation / amenity space at the edge of the settlement.
H6 (W), G6	Amend boundary to include built community facility development physically related to the settlement.
H5, G5	Amend boundary to include built residential development physically related to the settlement.
15	Amend boundary in the interest of consistency to include curtilages of properties that do not have the capacity to substantially extend the built form of the settlement.
15 (E)	Amend boundary to exclude area of land more closely related to the countryside.
J5, J4, I5	Amend boundary to include built residential development and curtilage of properties that do not have the capacity to extend the built form of the settlement and are physically related to the built form of the settlement.
K5	Amend boundary to follow defined physical feature.
J6	Amend boundary to exclude area of land more closely related to the open countryside.
J7	Amend boundary to exclude recreational space at the edge of the settlement.
J8, I8	Amend boundary to include area of built residential development physically related to the settlement.
18	Amend boundary to include built residential development that relate more closely to the built form of the settlement and to include curtilages of properties that do not have the capacity to extend the built form of the settlement.

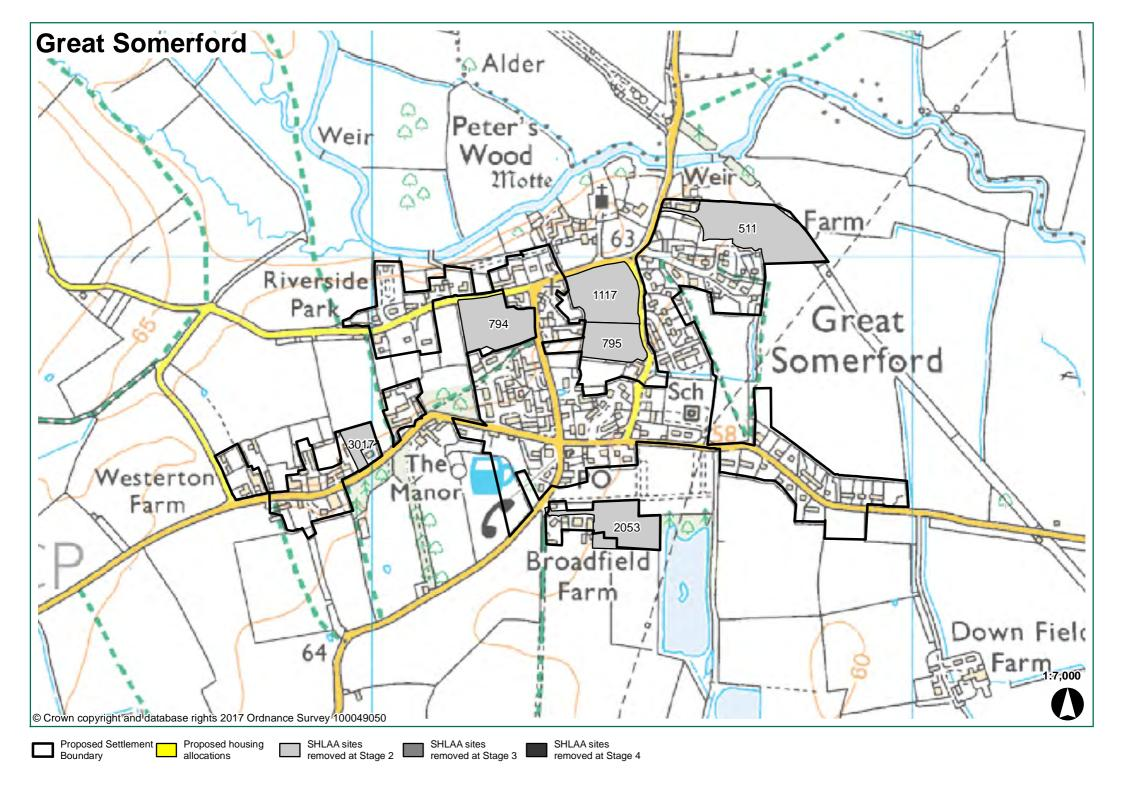
²⁰ Wiltshire Council (June 2017). Topic Paper 1: Settlement Boundary Review Methodology

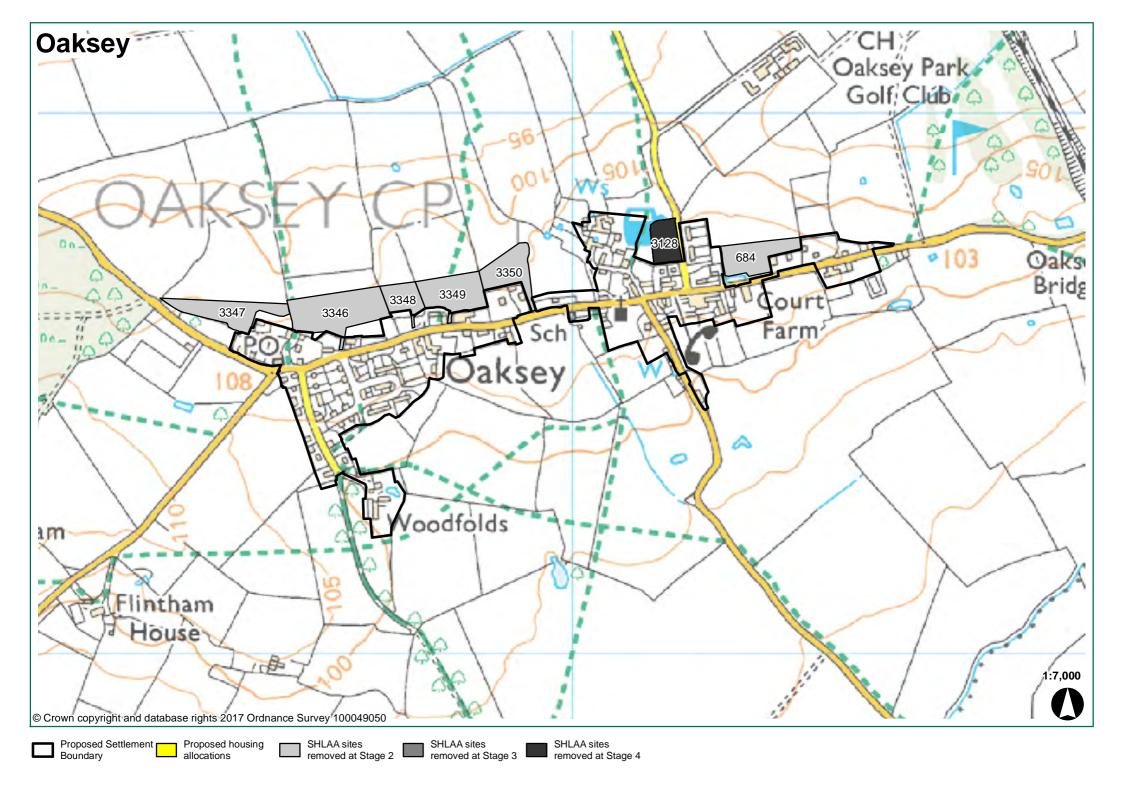
²¹ Text in brackets denotes location within grid square, to aid reader, e.g. (N) - 'north'; (S) - 'south'; (C) - 'centre'.

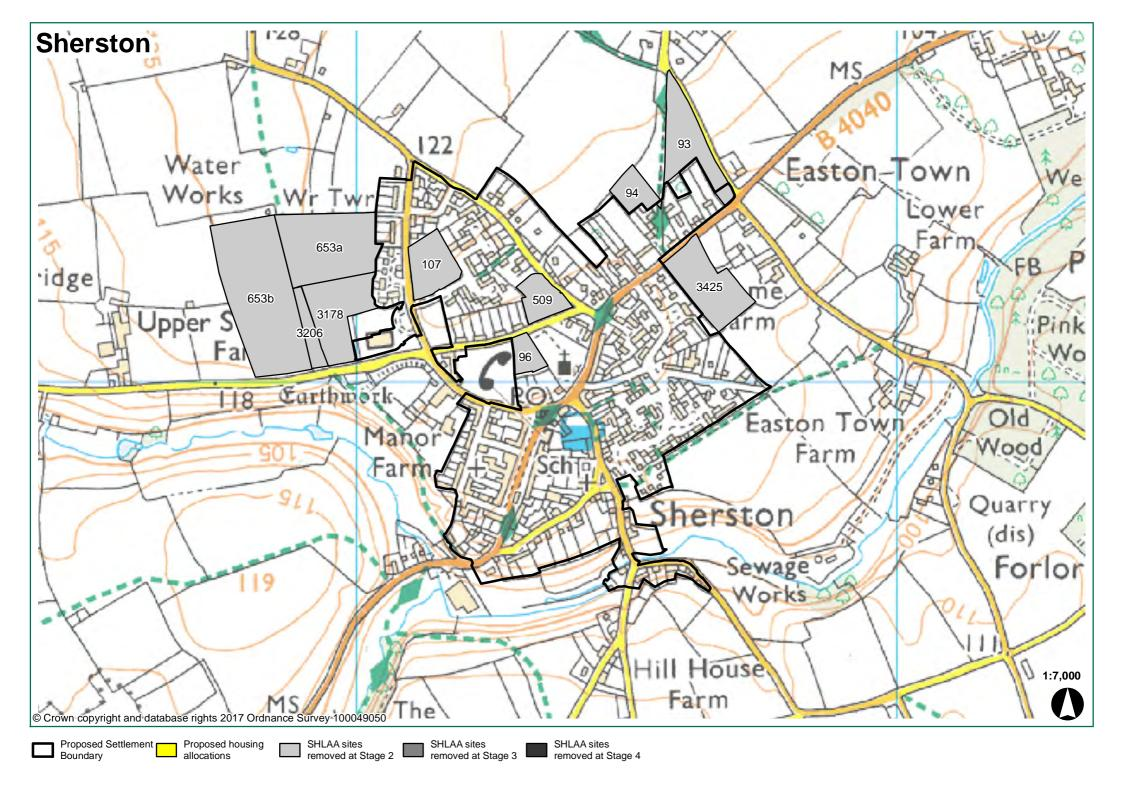
Appendix B: SHLAA sites considered during the site selection process					



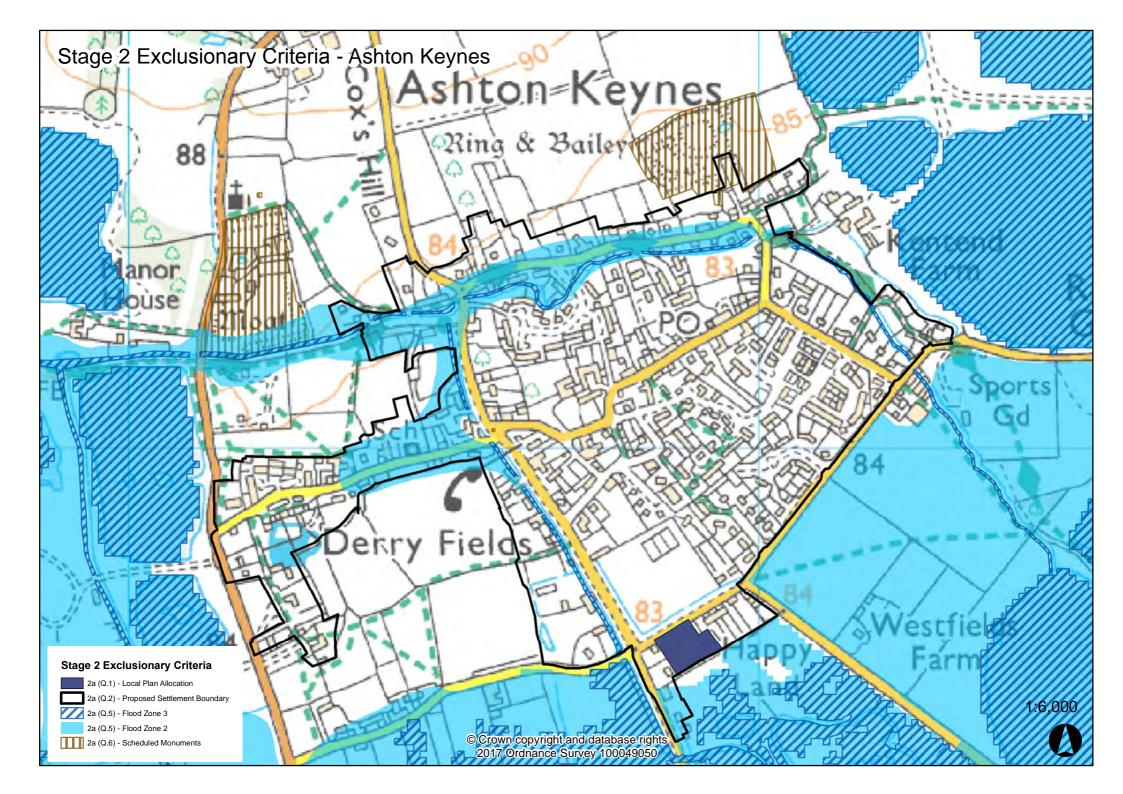


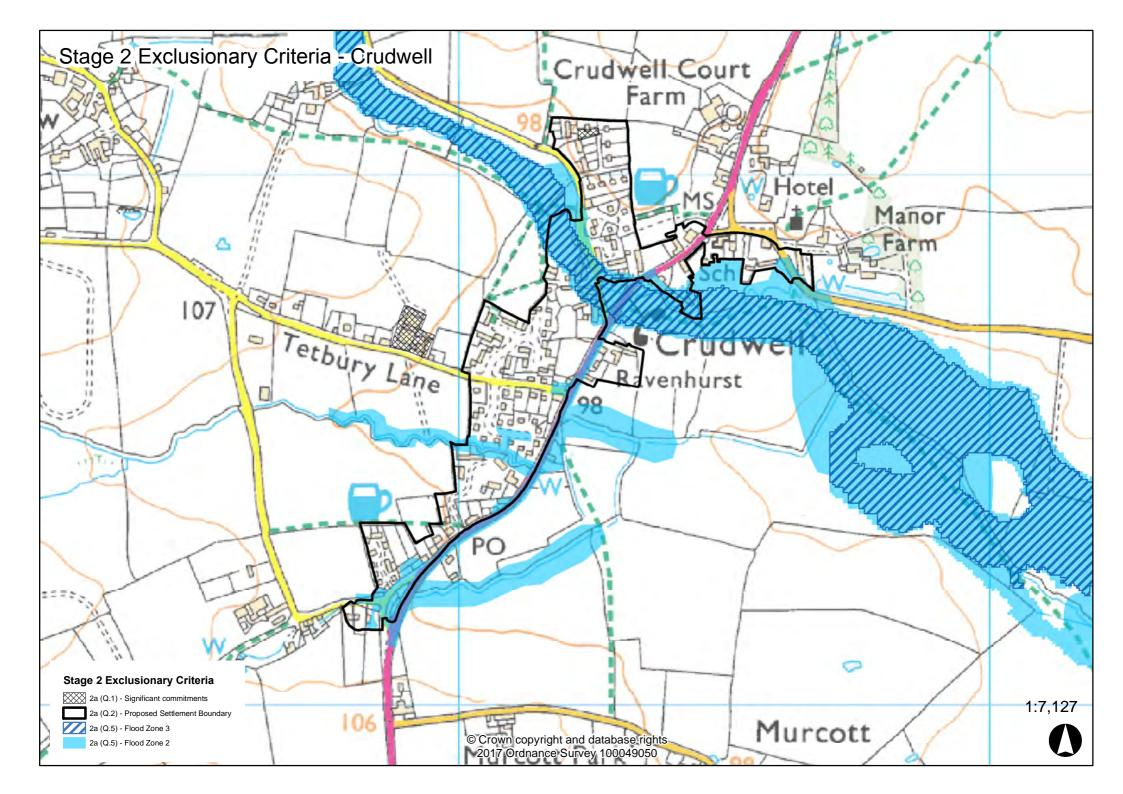


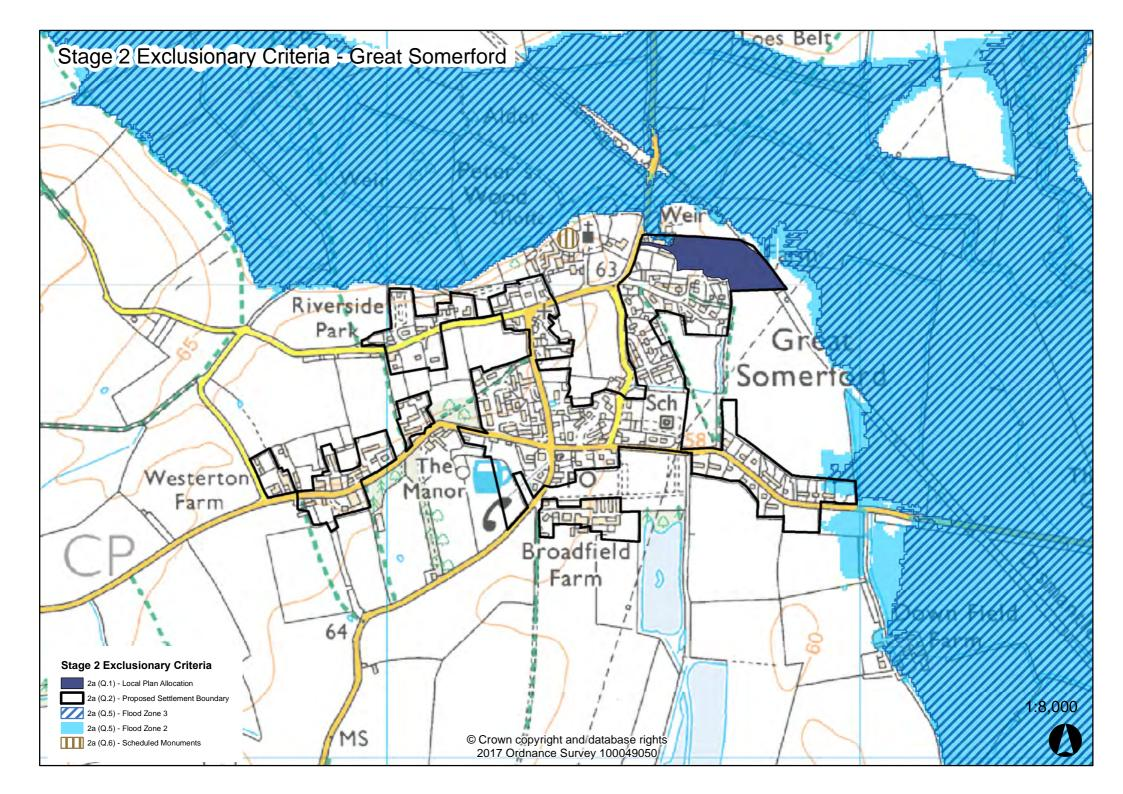


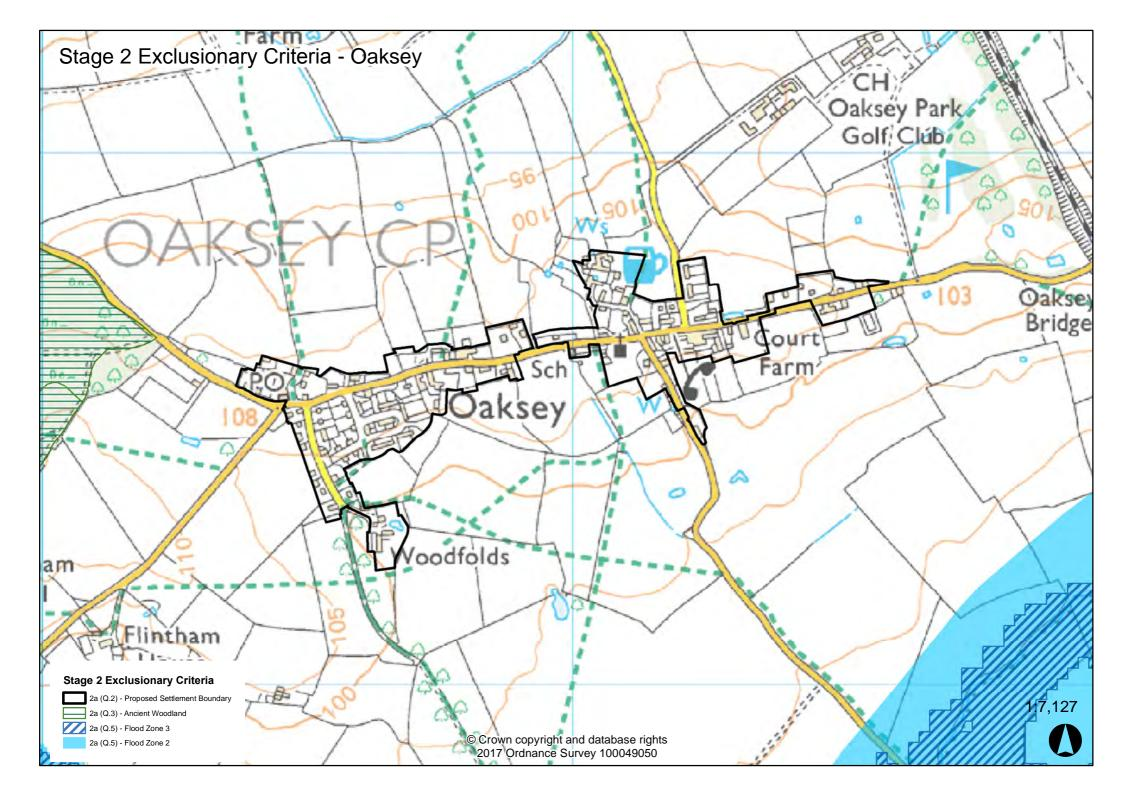


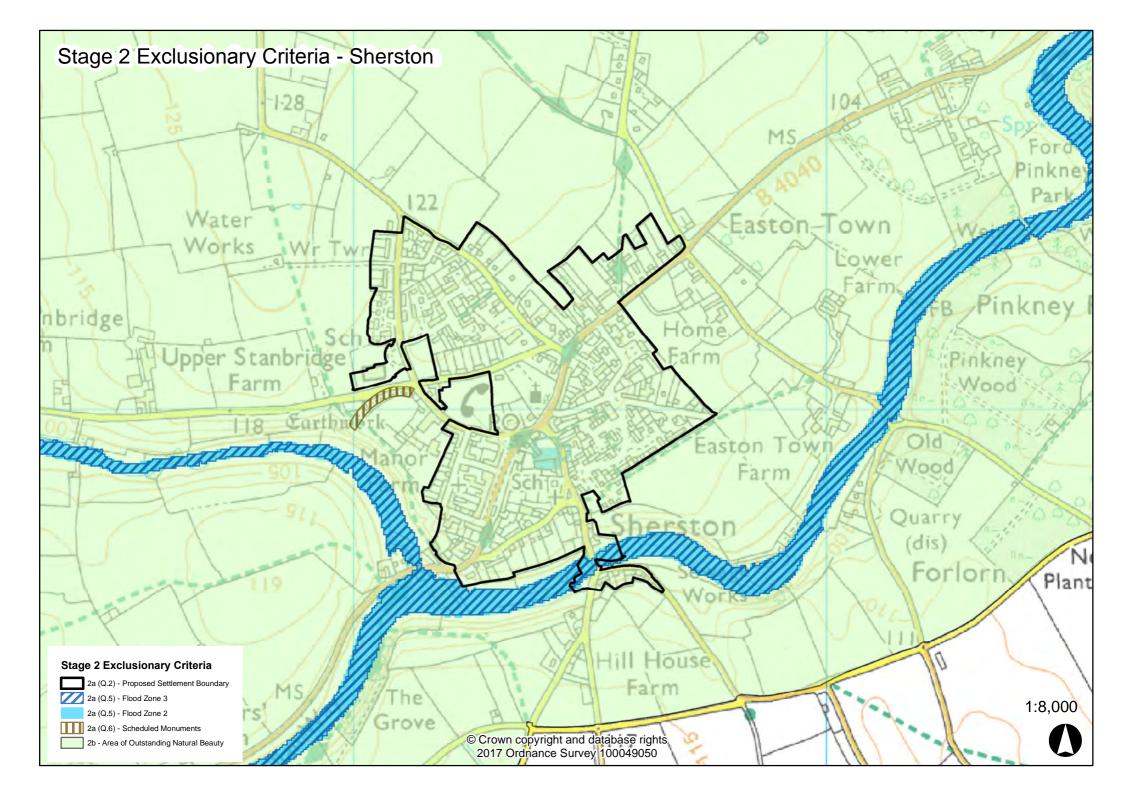
site selection	Exclusionary process	 c.ac.ca at of	90 24 01 111	











Appendix D: Assessment criteria and output from Stage 2a of the site selection process	

Table D.1 Stage 2a colour grading

Red	Green
Absolute exclusionary criteria associated with this site. Exclude this site from further appraisal.	Site has the potential to be suitable for allocation for residential development. Continue with discretionary appraisal.

Table D.2 Stage 2a exclusionary questions

Exclusionary questions

- 1. Is the SHLAA site fully or partly a commitment? Or is the site fully or partly within a Principal Employment Area, or other existing development plan allocation? Or is the site isolated from the urban edge of the settlement i.e. not adjacent to the settlement boundary and not adjacent to a SHLAA site that is?
- 2. Is the site fully or partly within the settlement boundary (22)?
- 3. Is the site fully or partly within one more of the following environmental designations of biodiversity or geological value (i.e. SAC, SPA, Ramsar sites, National Nature Reserve, Ancient Woodland, SSSI)?
- 4. Is the site fully or partly within green belt?
- 5. Is the site fully or partly within flood risk areas, zones 2 or 3?
- 6. Is the site fully or partly within areas involving any of the following internationally or nationally designated heritage asset (i.e. World Heritage Site, Scheduled Ancient Monument, Historic Park and Garden, Registered Park and Garden, Registered Battlefield)?

The approach to site selection and the relationship with the settlement boundary, both adopted and emerging, is described in Topic Paper 2: Site Selection Methodology

Table D.3 Stage 2a assessment for Malmesbury Community Area Remainder

Area of	Area of search: Malmesbury Community Area Remainder	ury Commun	ity Are	ea Re	mail	nder					
SHLAA Site Ref	Site Name	Capacity	S (exc	Strategic (exclusionary) criteria ⁽²³⁾	gic onary a(23)	S	Remaining developable site capacity	Land available? Y/N ⁽²⁴⁾	Land developable? Y/N ⁽²⁵⁾	Consideration	Recommendation (take forward/ remove)
			1 2	က	4 5	9					
Ashton Keynes	Keynes										
151	AB Haulage Contractors L	12	> Z							Site within the settlement boundary.	Remove
614a	Church Farm	22	>							Exclusionary criteria not met, however site is detached from the settlement.	Remove
614b	Cox's Hill	51	>							Exclusionary criteria not met, however site is detached from the settlement.	Remove
702	Dairy Farm Bungalow and Diary Fields	29	z	Z	c Z	Z	51	>	>	Exclusionary criteria not met, take forward for further consideration.	Take forward

Y = Yes, N = There is no appropriate vehicular access and/or vehicle access to the site would be more than likely to require additional land owned by a third party
Following Landowner Survey: Y = Yes (Green), N = No (Red), U = Unknown (Red), M = In multiple ownership (Red - unless any available land retains deliverability and viability i.e. access, >5 dwelling site capacity)
N = No (Green), P = Partly (Red), Y = Yes (Red) 25 24

23

		Remove	Remove	Remove	Remove
	Owner confirmed deliverability.	It is uncertain how suitable access to this site will be achieved, remove from further consideration.	Site removed as site is entirely within Flood Zone 2.	Exclusionary criteria not met, however landowner did not respond to deliverability questionnaire so removed from further consideration.	Site is located within the settlement boundary.
		Z			
		>-		D	
		-		65	
Jer		z		z	
ainc		z	>	z	
Sem.		z	Z	Z	
ea R		z	Z	Z	
Are		z	Z	z	>
nity		z	Z	z	z
ry Commu		-	26	65	rc
Area of search: Malmesbury Community Area Remainder		Vine View	Land at the Derry	Land fronting Derry Fields	Ellison Coaches
Area of s		722	1105	3119	3511

Area of	Area of search: Malmesbury Community Area Remainder	ry Commu	nity A	rea R	emai	inder					
										·	
Crudwell	_										
3233	Land at Ridgeway Farm	2	<u>_</u>	z z	z	z	02	>	>	Exclusionary criteria not met, take forward for further consideration NB planning application - 5/03136/OUT: proposed development of 10 dwellings. Owner confirmed deliverability.	Take forward
Great So	Great Somerford										
511	Brook Farm	43	>							Site is committed. The part of the site that is outside of the saved H2 housing allocation is marginal.	Remove

	onary Take forward not met, ward for ration.	onary Take forward not met, ward for ration.	Exclusionary Criteria not met, however land owner did not respond to deliverability questionnaire, so removed from further consideration	Site is partially committed and the residual area of the site has capacity for only 4 dwellings. Site removed from further consideration.
	Exclusionary criteria not met, take forward for further consideration.	Exclusionary criteria not met, take forward for further consideration.	Exclusionary criteria not me however land owner did not respond to deliverability questionnaire, so removed from further consideration	Site is partially committed and the residual area of the site has capacity for only 4 dwellings. Site removed from further consideration.
	>	>		
	>	>	⊃	
ainder	N N 27	Z Z	Z Z	
Remai	Z	z	z	
еа F	Z	Z	z	
ty A	Z	Z	z	
nuni	Z	Z	Z	>
ury Comm	27	18	58	56
Area of search: Malmesbury Community Area Remainder	Mills Farm (Site 1)	Mills Farm (Site 2)	Land at Park Lane	Broadfield Farm
Area of	794	795	1117	2053

Area of	Area of search: Malmesbury Community Area Remainder	y Commur	ity /	Area	Re	mai	Jdei						
3017	Manor FarmhouseWest Street	თ	z	۵.	z		z		ത	>	>	Exclusionary criteria not met, take forward for further consideration Southern third within SB.	Take forward
Oaksey													
3128	Land off Wick Road	1	z	Z	z	Z	Z		11	>	>	Exclusionary criteria not met, take forward for further consideration.	Take forward
3346	Haywards, The Street	59	Z	>	z	Z	z -	_	29	>-	z	It is uncertain how direct vehicular access to this site is to be achieved.	Remove
3347	Jones Ground, The Street	17	z	Z	z	Z	Z		17	>	Z	The site is not directly adjoining the highway (10m distance from highway) and third party land maybe required for access to be achievable.	Remove

	Area of search: Malmesbury Community Area Remainder	y Commui	nity ,	Area	Re l	mair	ıdeı					
Paddoo Street	Paddock, The Street	10	Z	Z	z	Z	Z	10	>	Z	It is uncertain how direct vehicular access to this site is to be achieved.	Remove
Street Farm Paddocks, T Street	Street Farm Paddocks, The Street	18	z	>-	z	Z	Z	18	>	Z	It is uncertain how direct vehicular access to this site is to be achieved. Eastern / southern half of site within SB.	Remove
Sprou	Sproutings, The Street	14	Z	Z	z	Z	Z	41	>	z	It is uncertain whether direct suitable vehicular access to this site is achievable.	Remove
Sherston												
Rear	Rear of 48	59	z	<u></u>	z	Z	Z		D .		Exclusionary criteria not met however uncertainty of deliverability due to no response	Remove

		Remove	Remove
	received from owner. Remove from consideration. Southern entrance within SB. Multiple ownership.	Exclusionary criteria not met, however uncertainty of deliverability due to no response received from owner. Remove from consideration.	Exclusionary criteria not met however uncertainty of deliverability due to no response received from owner. Remove from consideration.
		D .	D
e		z	z
emainde		Z	Z
		Z	Z
a R		z	Z
Are		z	>
nity		z	z
ıry Commu		-	ര
Area of search: Malmesbury Community Area Remainder		Rear of 34	The Vicarage
Area of s		76	96

	Remove	Remove	Remove	Take forward
	Exclusionary criteria met as site is a completion or commitment, and within settlement boundary.	Site is at least partially completed or committed – and fully within settlement boundary.	Exclusionary criteria not met, however access to site is narrow and it is not certain how suitable access would be achieved.	Exclusionary criteria not met. Site could be taken forward for further consideration.
			Z	>
			Υ	>
			48	79
ainder			z	Z
			Z	Z
3em			z	Z
ea			Z	Z
y Ar		>	Z	Z
unit	>	<u> С</u>	Z	Z
ry Comm	20	13	48	79
Area of search: Malmesbury Community Area Remainder	Land off Knockdown Road	The Elms	Land at Knockdown Road	Land to the North of Sopworth Road, adjacent to H*
Area of	107	509	653a	653b

	Take forward	Remove	Take forward
	Exclusionary criteria not met. Site could be taken forward for further consideration. Southern boundary adjacent to Sherston conservation area.	Exclusionary criteria not met however the owner did NOT respond to deliverability questionnaire and therefore uncertainty of deliverability means that the site should not be taken forward for further consideration.	Exclusionary criteria not met. Site could be
	>		>
	>	ח	>
	33	10	32
ainder	z	z	Z
nain	z	z	Z
a Rei	z	z	z
Area	Z	Z	Z
nity	z	Z	Z
ry Commu	33	10	32
Area of search: Malmesbury Community Area Rem	Land adj. Sherston primary school	Land at Hillberry Lodge	Land at Easton Town
Area of	3178	3206	3425

taken forward for further consideration.		
ta. for		

Table D.4 SHLAA sites considered at Stage 2a for Malmesbury Community Area Remainder

Settlement	SHLAA sites removed due to application of exclusionary criteria (Stage 2a)	SHLAA sites taken forward to the next stage (2b)
Ashton Keynes	151, 614a, 614b, 722, 1105, 3119, 3511	702
Crudwell	None	3233
Great Somerford	511, 1117, 2053	794, 795, 3017
Oaksey	684, 3346, 3347, 3348, 3349, 3350	3128
Sherston	92, 93, 94, 96, 107, 509, 653a, 3206	653b, 3425, 3178

Appendix E: Assessment criteria and output from Stage 2b of the site selection process

Table E.1 Stage 2b assessment of Large Villages in the Malmesbury Community Area Remainder

Have local housing needs for the plan period already been met? Mumber of dwellings ir village (2006)(26) Housing completion (2006 – 2016)(27) Developate commitme (2016 – 20) Proportion growth of village (200

2011 census data (minus housing completions 2011-2016)

Note: Completions and commitments may not add up to the total for the Area of Search, as the total also includes housing development outside of the Large Villages e.g. at Small Villages and open countryside.

26 27

Assessment Criteria			Large Villages		
	Ashton Keynes	Crudwell	Great Somerford	Oaksey	Sherston
Have local housing needs already been considered by a sufficiently advanced neighbourhood plan?	The Neighbourhood Plan was made 31 May 2017.	The Neighbourhood Plan has been held in abeyance. The Rural Housing Needs Survey conducted in January 2015 identified a need for 6 affordable rented properties and 2 shared ownership properties in Crudwell. These figures only represent the needs of those who responded to the Parish Survey and as such may underestimate the total affordable housing need in the parish. The need for affordable housing, based on the housing register indicated a further 26	The Neighbourhood Plan was submitted on 15 September 2016. There was a hearing session in March 2016. The Examiner recommended further work to agree a proposal for formerly excluded site. Additional consultation required (3 weeks). In 2013, a Housing Needs Survey identified a local requirement for the following types and tenure of property until 2015:	The Neighbourhood Plan is in early stages of development. Work is being undertaken on the settlement boundary review and proposed housing allocation/s. No Housing Needs Survey.	The Neighbourhood Plan is in preparation and is seeking to allocate housing at the village. In 2013, a Housing Needs Survey noted 80 additional dwellings within recent years, including 14 affordable dwellings; and identified, until 2015. Subsidised rented housing • 3 x one bed homes for singles / couples (1x single-level accommodation)

Crudwell Great Somerford Oaksey Sherston households seeking and around the Parish home ownership of Crudwell. Shared / Low cost for families (1x single-level accommodation) • 1x three bedroom home of Crudwell. • 1x three bedroom home accommodation) • 3x three bed home for families (1x single-level accommodation) • 1x three bedroom home of Crudwell. • 1x three bedroom accommodation) • 3x three bed home for a family home ownership home ownership with personal care, warden). • 2x tour bed homes for families accommodation) • 3x two bed homes for families accommodation) • 2x tour bed homes for families accommodation) • 3x two bed homes for families accommodation) • 2x tour bed homes for families accommodation) • 3x two bed homes for families accommodation) • 2x four bed homes for families accommodation) • 3x two bed homes for families accommodation) • 2x four bed homes for families accommodation) • 3x families accommodation) • 2x four bed homes for families for families for families accommodation) • 3x families for fami	
Shared / Low cost home ownership •1x one bedroom home •1x two bedroom home •1x three bedroom home Sheltered housing for older people •1x two bedroom subsidised rented home (providing help with personal care, warden).	
	hous and of C

Assessment Criteria			Large Villages		
	Ashton Keynes	Crudwell	Great Somerford	Oaksey	Sherston
Are there any potential environmental constraints (e.g. strategic environmental/landscape designations and heritage assets)?	Ashton Keynes is located fully within a Minerals Safeguarding Area. The village is within the Cotswold Water Park, with Flood Zones 2 and 3 to south, east and west. There is also Flood Zone 2 running through the village (River Thames). To the east and west are County Wildlife Sites. The village is within a Conservation Area, with six Scheduled Ancient Monument. Thames Path National Trail also passes through the parish.	There is Flood Zone 2 and 3 dissecting the village in the north, and stream running south to the east of the village a designated Conservation Area at this settlement.	Somerford has Flood Zone 2 and 3 to the north and east. The northern boundary has the Bristol River Avon County Wildlife Site running the length of it. The whole village is within a Conservation Area, with a large amount of listed buildings.	There is a designated Conservation Area across the village with the exception of the newer development in the south west of the village. The northern boundary of the village has by rolling landscape to the north of the village.	Sherston is located fully within the Cotswolds Area of Natural Beauty. There is the river running to the southern boundary of the village which is Flood Zone 2 and 3. Alongside this is the Manor Farm Meadows County Wildlife Site. There is a Conservation Area within the central (southern) area of the village.

Assessment Criteria			Large Villages		
	Ashton Keynes	Crudwell	Great Somerford	Oaksey	Sherston
Are there any known strategic infrastructure	Primary school provision	Primary school provision	Primary school provision	Primary school provision	Primary school provision
transport and utilities)?	The school is full but a small expansion may be possible.	The school is full but is on a site capable of expansion.	The school has surplus places at present and would benefit from	The school has some surplus places at present	The school is full in some year groups but the in area birth
	Secondary school provision	Secondary school provision	nousing within their catchment area.	and should be able to accommodate the	rate is dropping. Our forecasts now suggest that
	Malmesbury Secondary School is	Malmesbury Secondary School is	secondary school provision	pupils arising from the proposed level of development	numbers in the school could fall. Therefore some
	torecast to be full but could be expanded using contributions to	could be expanded using contributions to	Malmesbury Secondary School is forecast to be full but	with no expansion. The site is very	development in the village could be an option.
	arising from these developments.	arising from these developments.	using contributions to cater for the pupils arising from these	constrained so the school could not expanded.	Secondary school provision
	Transport	Transport	developments. Transport	Secondary school provision	Malmesbury Secondary School is
	A regular bus service exists connecting the village with	The A429 (a Primary Route) runs through the settlement.		Malmesbury Secondary School is forecast to be full but could be expanded using	could be expanded using contributions to cater for the pupils arising from these developments.

Assessment Criteria			Large Villages		
	Ashton Keynes	Crudwell	Great Somerford	Oaksey	Sherston
	Cirencester, Cricklade and Swindon.	A regular bus service exists connecting the village with Chippenham, Cirencester and Bath.	A regular bus service exists connecting the village with Chippenham, and Malmesbury.	contributions to cater for the pupils arising from these developments. Transport A regular bus service exists connecting the village with Malmesbury and Cirencester.	Transport A regular bus service exists connecting the village with Malmesbury and Chippenham.
How did the parish council respond to previous consultations on the Wiltshire Housing Sites Allocations Plan?	The preparation of the draft Plan is well advanced and is expected to submit it to Wiltshire Council in November 2015. The draft Plan provides for two sites which will more than meet local needs for	The Parish Council advised the council that it would not be submitting information to the consultation on the Housing Site Allocations DPD.	The draft neighbourhood plan is drafted and the 6 week consultation with the parish finished on 16th August 2015. It is allocating 35 dwellings on 5 sites (12 affordable). These are not SHLAA sites.	The Parish Council did not respond to consultation on the Housing Site Allocations DPD. On the parish website they state: 'The Parish Council has	The Parish Council did not respond to consultation on the Housing Site Allocations DPD.

Assessment Criteria			Large Villages		
	Ashton Keynes	Crudwell	Great Somerford	Oaksey	Sherston
	the foreseeable future (Policy HSP1 - draft SHLAA 151: AB Carter Haulage, Happy Land, 11 houses (max) and SHLAA 484 The former Cotswold Community, now called Ashtonfields - 48 houses (max). Site assessment work has been undertaken, sites have been subjected to evidence-based scrutiny using a pro-forma informed by NPPG. Large-scale house building, either within the village or immediately adjacent		(www.greatsomerford.info and click "Neighbourhood Plan).	forwarded its outright and total opposition to these sites. They are all outside our residential boundary and are not required to satisfy future housing needs in Oaksey.'	

Assessme	Assessment Criteria			Large Villages		
		Ashton Keynes	Crudwell	Great Somerford	Oaksey	Sherston
		to it, is not favoured because there is no local need for it				
		(Requirement of 15 has been identified).				
Sites	How many	8 sites	1 site	6 sites	7 sites	10 sites
the Strategic Housing Land Availability Assessment	sites were submitted to the SHLAA?	SHLAA sites 151, 702, 722, 1105, 3119, 614a, 614b, 3511	SHLAA site 3233	SHLAA sites 511, 794, 795, 1117, 2053, 3017	SHLAA sites 684, 3128, 3346, 3347, 3348, 3349, 3350	SHLAA sites 93, 94,, 96, 107, 509, 653a, 653b, 3206, 3425, 3178
	How many	1 (51 dwellings)	-	т	-	ю
	SHLAA sites do not meet the Stage 2a strategic	SHLAA site: 702	(70 dwellings)	(54 dwellings)	(11 dwellings)	(134 dwellings)
	constraints and could be taken forward for more detailed		SHLAA site 3233	SHLAA sites 794, 795, 3017	SHLAA site 3128	SHLAA sites 653b, 3425, 3178

	Sherston		Yes. Sherston is constrained by the AONB, and it is the only large village within the CAr that is. The primary school is full and not be capable of expansion. There is a neighbourhood plan in development also which is proposing to allocate housing within the village.
	Oaksey		No. The neighbourhood plan is not significantly progressed, and there is no designation or infrastructure constraint, to prevent further consideration of Crudwell for the site selection process.
Large Villages	Great Somerford		Yes. The Neighbourhood Plan is sufficiently advanced and there is no need to consider the village in the site selection process.
	Crudwell		No. The neighbourhood plan is not significantly progressed, and there is no designation or infrastructure constraint, to prevent further consideration of Crudwell for the site selection process.
	Ashton Keynes		Yes. The Neighbourhood Plan was made 31 May 2017.
Assessment Criteria		assessment (total remaining capacity ⁽²⁸⁾)?	Taking the above into account, is there any justification for removing the Large Village from further consideration in the site selection process?
Assessme			Summary and conclusions

See Appendix 4 to this paper for the full assessment of SHLAA sites at Stage 2a of the site selection process.

Assessm	Assessment Criteria			Large Villages		
		Ashton Keynes	Crudwell	Great Somerford	Oaksey	Sherston
						These factors would preclude Sherston from further consideration in the site selection process.
	Conclusion:	REMOVE	TAKE FORWARD	REMOVE	TAKE FORWARD	REMOVE

Table E.2 SHLAA sites considered during the Stage 2b assessment of Large Villages in the Malmesbury Community Area Remainder

Settlement(s)	SHLAA sites removed through consideration of Large Villages (Stage 2b)	SHLAA sites taken forward to the next stage
Ashton Keynes	702	None
Crudwell	None	3233
Great Somerford	794, 795, 3017	None
Oaksey	684, 3346, 3347, 3348, 3349, 3350	3128
Sherston	653b, 3425, 3178	None

Appendix F: Assessment criteria and output from Stage 3 of the site selection process	

Table F.1 Stage 3 colour grading⁽²⁹⁾

Significant effect	Major positive effect (+++) Option likely to have a significant major positive effect on the objective as it would significantly help resolve an existing issue or maximise opportunities
	Moderate positive effect (++) Site/Option likely to have a significant moderate positive effect on the objective with substantial improvements likely in the area
Minor effect	Minor positive effect (+) Site/Option likely to have a minor positive effect on the objective as enhancement of existing conditions may result
Uncertain effect	Uncertain effect (?) Effect is uncertain and further information is required to establish potential effects
Neutral effect	Neutral or no effect (0) On balance, site/option likely to have a neutral effect on the objective or no effect on the objective
Minor effect	Minor adverse effect (-) Site/Option likely to have a minor adverse effect on the objective because mitigation measures are achievable to reduce the significance of effects
Significant effect	Moderate adverse effect () Site/Option likely to have a significant moderate adverse effect on the objective with difficult or problematic mitigation
	Major adverse effect () Site/Option likely to have a significant major adverse effect on the objective with no satisfactory mitigation possible. Site may be inappropriate for housing development

Table F.2 Stage 3 Sustainability Appraisal objectives

Sustainal	Sustainability Appraisal objectives		
1	Protect and enhance all biodiversity and geological features and avoid irreversible losses		
2	Ensure efficient and effective use of land and the use of suitably located previously developed land and buildings		
3	Use and manage water resources in a sustainable manner		
4	Improve air quality throughout Wiltshire and minimise all sources of environmental pollution		
5	Minimise our impacts on climate change and reduce our vulnerability to future climate change effects		
6	Protect, maintain and enhance the historic environment		
7	Conserve and enhance the character and quality of Wiltshire's rural and urban landscapes, maintaining and strengthening local distinctiveness and sense of place		
8	Provide everyone with the opportunity to live in good quality, affordable housing, and ensure an appropriate mix of dwelling sizes, types and tenures		
9	Reduce poverty and deprivation and promote more inclusive and self- contained communities		
10	Reduce the need to travel and promote more sustainable transport choices.		
11	Encourage a vibrant and diversified economy and provide for long-term sustainable economic growth		
12	Ensure adequate provision of high quality employment land and diverse employment opportunities to meet the needs of local businesses and a changing workforce		

Table F.3 Stage 3 scoring summary chart for Malmesbury Community Area Remainder

Area of sea	Area of search: Malmesbury Community Area Remainder	y Commun	ity Are	a Rem	ainder											
* * III 0	,	77.0	SA O	SA Objectives	es											ls site
Site Ref	ore name	Site Capacity	-	7	က	4	5a	5b	9	7	∞	6	10	1	12	proposed for Stage 4?
Crudwell																
Site 3233	Land at Ridgeway Farm	c.81			-	1	-	1	1		‡			+	+	Yes
Oaksey																
Site 3128	Land off Wick Road	c.11			-		-	1	1	-	‡	-	-	+	+	Yes

Sustainability Appraisal - Summary of Assessment

Site 3233 - Land at Ridgeway Farm, Crudwell

Site Overview

This site option is located in Crudwell. With an area of 3.58ha the site has a capacity for approximately 81 dwellings, although mitigation measures could reduce this number.

Assessment Results

No major adverse effects have been identified for this site.

One moderate adverse effect has been identified. The site is within Source Protection Zone 1 and potential significant effects on water quality could arise from development. Any discharge into the local watercourses would need to be at a controlled rate, however surface water systems are already at capacity in this location (SA Obj. 3).

The assessment has identified a range of minor adverse effects. There are no designations on the site and no known protected species. BAP Priority habitat (hedgerows) is present on site, and Great Crested Newt are within 250m of the site. Ecological assessment of the site would be required (SA Obj. 1). Development of the site would result in the inevitable loss of greenfield / agricultural land (SA Obj. 2). The site is not within an AQMA but there are likely to be minor adverse effects arising from development in this location due to the likely increase in vehicular trips. Such issues could relate *inter alia* to noise, dust and lighting (SA Obj. 4). Whilst greenhouse gas emissions will inevitably be increased through development, this can be mitigated through incorporating into the design measures to reduce energy demand and increase energy efficiency, as well as promoting of low carbon energy sources and encouraging sustainable building practices (SA Obj. 5a). The site is located within Flood Zone 1 however due to the size of the site, a Flood Risk Assessment would be required (SA Obj. 5b).

Minor adverse effects have also been identified as although the site does not directly affect any designated heritage assets and is unlikely to affect the setting of Crudwell Conservation Area 110m to the east, the archaeological potential of the site is assessed as 'medium'. A Heritage Impact Assessment would nonetheless be required, as would an archaeological assessment (SA Obj. 6). Development at this site would result in potential landscape and visual impacts, however it is considered that these could be successfully mitigated with robust mitigation and enhancement strategies. Public footpath CRUD9 is due to be extended as part of a recently permitted development on the site and will pass through the site; this may require diversion (SA Obj. 7). The site is located within a reasonable walking / cycling distance to the centre of the village however consideration of capacity in local schools and health facilities would need to be undertaken. The local primary school is full but expansion may be possible (SA Obj. 9). The site has existing access and is closely related to the village and is within walking distance of the services and facilities within the settlement but part of the route lacks a footway. Scope to extend footpath provision would need to be investigated (SA Obj. 10).

Sustainability Appraisal - Summary of Assessment

Site 3233 - Land at Ridgeway Farm, Crudwell

The assessment has also identified one major and two minor beneficial effects. The site will have a major positive contribution to housing supply and help meet local needs and has the potential to deliver a significant level of affordable units alongside open market units (SA Obj. 8). Minor beneficial effects may also arise as the development would potentially directly assist in the support of viable local shops and services as well as generate direct and indirect construction employment, and will help stimulate the local economy once built (SA Obj. 11). Although the site allocation is for housing, this in itself will generate direct and indirect construction employment, and will help stimulate the local economy once built (SA Obj. 12).

Notwithstanding the moderate adverse effects which would need to be addressed, this site is assessed as more sustainable within this area of search.

Table F.5

Sustainability Appraisal - Summary of Assessment

Site 3128 - Land off Wick Road, Oaksey

Site Overview

This site option is located in Oaksey. With an area of 0.39ha the site has a capacity for approximately 11 dwellings; although mitigation measures may reduce this number.

Assessment Results

No major adverse effects have been identified for this site.

One moderate adverse effect has been identified. The site forms an important open space within Oaksey Conservation Area and is located close to listed buildings; development of the site may affect the setting to these assets and their significance. A Heritage Impact Assessment would be required and mitigation measures may result in the need to reduce the extent and/or density of development. Archaeological potential of the site is 'medium' and archaeological assessment would be required (SA Obj. 6).

The assessment has identified a range of minor adverse effects. There are no designations on the site however there is BAP Priority Habitat (Hedgerow) on site and potential protected species in the wider area. Ecological assessment of the site would be required (SA Obj. 1). Development of the site would result in the inevitable loss of greenfield / agricultural land (SA Obj. 2). The site is within Source Protection Zone 2 and potential water quality impacts would need to be investigated. There is capacity in water supply and sewers (SA Obj. 3). The site is not within an AQMA but there are likely to be minor adverse effects arising from development in this location due to the likely increase in vehicular trips. Such issues could relate *inter alia* to noise, dust and lighting (SA Obj. 4). Whilst greenhouse gas emissions will inevitably be increased through development, this can

Sustainability Appraisal - Summary of Assessment

Site 3128 - Land off Wick Road, Oaksey

be mitigated through incorporating into the design measures to reduce energy demand and increase energy efficiency, as well as promoting of low carbon energy sources and encouraging sustainable building practices (SA Obj. 5a).

Minor adverse effects have also been identified. There are no surface water systems at this location and surface water flows to land drainage systems. The site would be unable to proceed without a satisfactory surface water outfall being installed. (SA Obj. 5b). Development of the site could affect the character and appearance of the site and its surroundings, though this could be mitigated through a landscape plan incorporated into the development (SA Obj. 7). The site is located within a reasonable walking/cycling distance to limited services and facilities in the village centre however consideration of capacity in local schools and health facilities would be required; the primary school has some surplus places at present. Secondary school capacity is forecast to be full but expansion could be possible (SA Obj. 9). The site is within walking distance of a number of the services within the village however a short section of the route lacks a footway; scope to extend footpath provision would need to be investigated (SA Obj. 10).

The assessment has also identified one moderate and two minor beneficial effects. The site will have a moderate positive effect through the contribution to housing supply and help meet local needs and has the potential to deliver affordable units alongside open market units (SA Obj. 8). The development would potentially have a minor beneficial effect by directly assisting in the support of viable local shops and services as well as generate direct and indirect construction employment, and will help stimulate the local economy once built (SA Obj. 11). Although the site allocation is for housing, this in itself will generate direct and indirect construction employment, and will help stimulate the local economy once built (SA Obj. 12).

Notwithstanding the moderate adverse effects which would need to be addressed, this site is assessed as more sustainable within this area of search.

Sustainability Appraisal - Conclusions & Recommendations

The aim of this assessment exercise has been threefold:

- Identification of more sustainable (preferred) site options for consideration in the preferred allocations;
- Identification of less sustainable (not preferred) site options which should only be considered
 if more sustainable options are undeliverable or if there are other reasons for considering
 these sites: and
- Identification of sites which should not be considered further

The following conclusions and recommendations are reached:

More sustainable options for development:

- Site 3233 Land at Ridgeway Farm, Crudwell
- Site 3128 Land off Wick Road, Oaksey

Less sustainable options for development:

No sites area assessed as less sustainable sites in this area of search

Sites which should not be considered further:

There are no sites which should not be considered further in this area of search

Appendix G: Assessment criteria and output from Stage 4a of the site selection process

Assessment of site options

G.1 The purpose of this stage, which involves five steps, is to select those 'SHLAA sites' that can be site allocations. The 'more sustainable' sites (site options) resulting from the assessment in Stage 3 are individually assessed in more detail for suitability and fit with the area strategy (steps 1-4). The conclusion selects preferred sites (step 5).

Table G.1 Site options resulting from Stage 3

SHLAA ref	Site Name	SHLAA site area (ha)	SHLAA capacity ⁽³⁰⁾
3233	Ridgeway Farm, Crudwell	3.58	70
3128	Wick Road, Oaksey	0.39	11
TOTALS			81

G.2 The discussion that follows focuses upon place/site specific constraints in the Malmesbury Community Area Remainder that will need to be addressed in policy terms in order to facilitate development. Much of what will be required to support subsequent planning applications will be guided by policies of the Wiltshire Core Strategy, national planning policy, guidance and standing advice. Therefore, matters such as the need for a Flood Risk Assessment and Heritage Impact Assessment will be directed by existing policy/advice and therefore not repeated throughout these reports. However, a range of Community Areas concerns/considerations have been raised by consultees at Stage 4A. For completeness, they are listed in the following table.

Table G.2 Generic considerations/ constraints and requirements to be addressed

Generic considerations/ constraints	Requirements to be addressed
Whilst the site options assessed in the Malmesbury Community Area Remainder are not the subject of ecological designations, development proposals would nonetheless need to ensure that existing habitats are protected and, where appropriate, bolstered in order to deliver wider environmental benefits.	Development proposals would need to be supported by a detailed ecological assessment in order to help inform any subsequent housing layout. On-site habitat features would need to be protected and strengthened through any subsequent planning application process. Where appropriate, areas of formal/informal open space should be identified and delivered through a subsequent planning application process.
In relation to groundwater, the area falls within Source Protection Zone 1 and Source Protection Zone 2. A risk based approach to managing the potential impact of development would be anticipated by policy/standing advice.	A hydrological/hydro-geological risk assessment may be required in order to support development proposals.
Parts of Crudwell are constrained in relation to foul sewer capacity and a scheme for improvements would likely be required in order to support development proposals. Whilst there are no planned improvement works scheduled in the area until after 2020, development proposals could help influence the development of the next Action Management Plan (AMP). There would be a requirement for an off-site connecting sewer to land drainage systems for surface water disposal.	An assessment of capacity in existing drainage systems would need to be undertaken in order to support any subsequent planning applications. Infrastructure upgrades may be required and agreed through dialogue with the relevant water utilities company/Lead Local Flood Authority.
Air quality, noise and lighting would need to be controlled on all sites through any subsequent construction and occupation phases.	Any subsequent planning application process would need to be supported by schemes to mitigate environmental impacts. Such matters are likely to be generic to all sites.

Sustainable drainage.	Housing proposals would need to respond positively to the predicted effects of climate change. Sustainable Drainage Systems (SuDS), rain water harvesting schemes and related measures would need to be designed into development proposals in line with Wiltshire Council's Ground Water Strategy and CIRIA Guidance (Part E, Chapter 25).
Crudwell Primary School is full but expansion could be possible through mitigation to support additional capacity to cater for pupils arising from development. The school site is capable of expansion.	Mitigation would likely be required for development to proceed. This may take the form of appropriate contributions / land towards improving pupil capacity.
Malmesbury Secondary School is forecast to be full but could be expanded.	Mitigation would likely be required for development to proceed. This may take the form of appropriate contributions towards improving school capacity provision.

SHLAA ref	Site Name
Site 3233	Ridgeway Farm, Crudwell

Figure G.1 Site 3233 - Ridgeway Farm, Crudwell

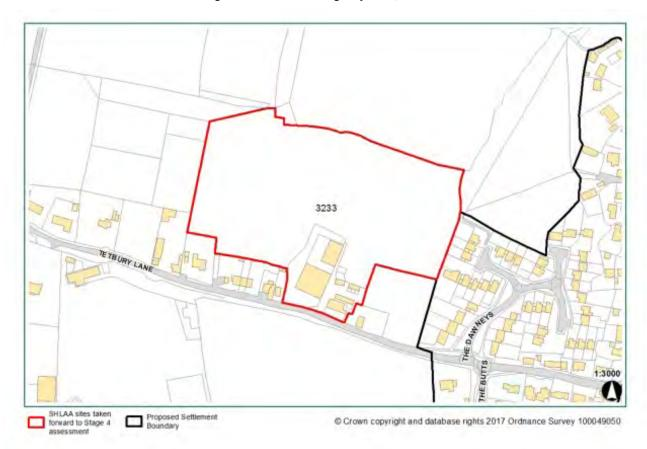


Table G.3 Site 3223 - Ridgeway Farm, Crudwell

SHLAA ref	Site Name
3223	Ridgeway Farm, Crudwell
Step 1	
SA effects and mitigation measures	Development proposals would need to conserve and reinforce the existing hedgerow/hedgerow tree (UK Biodiversity Action Plan (BAP) Priority Habitat) network in the area, particularly along the proposed northern and eastern boundaries. EDUCATION Development would lead to a requirement for new education facilities in the local area. This may take the form of appropriate contributions to support expansion.

SHLAA ref	Site Name
3223	Ridgeway Farm, Crudwell
	The site is relatively prominent in the wider landscape and there are also few strong existing features on which to create effective boundaries to development. A more modest extent of development would better reflect the pattern of development of the village and substantial planting will be necessary to establish a new edge to the village.
Accessibility	The site is reasonably well located in relation to village facilities which are within walking and cycling distance. Footways are not present on this part of Tetbury Lane.
	The development of the site would require highway improvement works to the junction of Tetbury Lane/ A429 in order to provide access and improvements for pedestrians along Tetbury Lane and, elsewhere where feasible, in order to access to the centre of the village. Details in respect of such a scheme would need to be included within any subsequent planning application.
	Development of the site would also involve an extension of public footpath CRUD9 to the west of the Dawneys, linking with Tetbury Lane to will allow for wider improvements to be delivered in relation to the local PRoW network.
Overall suitability	A part of the site has planning permission for the development of 10 dwellings (15/03136/OUT). This permission centres on previously developed land.
	A logical boundary that reflects the existing settlement pattern would develop land between the current consent and land to the east and north toward the Dawneys. This would allow for a scale of development of approximately 50 dwellings, thereby supporting the expansion of the village primary school. Land to the west of the current consent would remain undeveloped and in agricultural use.
	The site is also reasonably well-located in terms of access to village facilities and provides opportunities to increase pedestrian and cycle connectivity between the school and village hall.
	The site is relatively unconstrained and potential adverse effects are minor and considered capable of mitigation.
Step 2	
Fit with area strategy	The area vision refers to modest levels of development to meet local housing need and to support rural services and local employment opportunities at large villages in the area.

SHLAA ref	Site Name
3223	Ridgeway Farm, Crudwell
	The delivery of approximately 40 net additional dwellings would represent a significant contribution towards meeting the overall indicative requirements for the area. However the ability for this development to deliver the requirement of dwellings to support the extension of the school is a benefit to the community.
	The WCS points to the need to avoid development that might harm the special qualities of the Cotswolds AONB and this site is outside that designation.
Step 3	
Large Village site fit with Core Policy 1	Development of this site for approximately 50 dwellings would by itself represent a reasonably significant expansion of the village over the remainder of the plan period. There is no capacity at the village primary school and an additional classroom is necessary to enable development to proceed. A more significant scale of development at the village may therefore be appropriate in order to support school expansion and provide for local housing needs.
	Apart from Crudwell all the other large villages are producing neighbourhood plans. The Crudwell Parish Neighbourhood Area was designated in February 2015. However, plan preparation has been put on hold.
	Additional housing development at Crudwell would address an identified need for housing in the local area. The recent Rural Housing Needs Survey conducted in January 2015 identified a requirement for 6 affordable rented properties and 2 shared ownership properties in Crudwell. These figures only represent the needs of those who responded to the Parish Survey and as such may underestimate the total affordable housing need in the parish.
	Based on evidence from the Council's housing register, a further 48 households in the local area are actively seeking affordable housing. An allocation of land would bring forward affordable dwellings. This would meet the needs of the local community and clearly provide positive benefits.
Step 4	
Summary	The site would deliver a significant, but nonetheless acceptable and justified level of growth when considered within the context of the indicative housing requirements for the Community Area remainder.
	A logical boundary that reflects the existing settlement pattern would develop land between the current consent and land to the east and north toward the Dawneys. Land to the west of the current consent would remain undeveloped and in agricultural use.
	A development of approximately 40 dwellings (in addition to the 10 already permitted) would deliver significant benefits to the village and local area, including: affordable housing; and ability to secure additional capacity at the local primary

SHLAA ref	Site Name
3223	Ridgeway Farm, Crudwell
	school. The site is also reasonably well-located in terms of access to village facilities and provides opportunities to increase pedestrian and cycle connectivity between the school and village hall.
	All potential adverse effects are considered capable of successful mitigation. Therefore, the overall sustainability benefit to be accrued through the development of this site is considered to be good.

SHLAA ref	Site Name
Site 3128	Wick Road, Oaksey

Figure G.2 Site 3128 - Wick Road, Oaksey

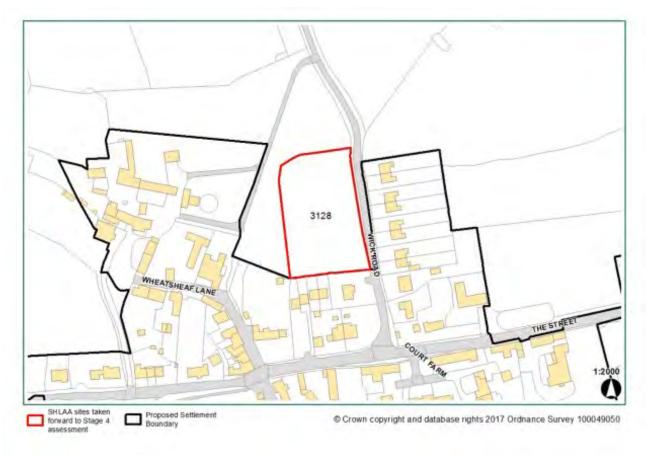


Table G.4 Site 3128 - Wick Road, Oaksey

SHLAA ref	Site Name
3128	Wick Road, Oaksey
Step 1	
SA effects and mitigation measures	The open character is also a local feature of the Conservation Area. The exposed nature of the site, particularly when viewed from the existing public rights of way network (e.g. OAKS 1) would be significantly compromised by built form; and problematic to mitigate. Adding screening to the site to mask development would exacerbate this issue further. HISTORIC ENVIRONMENT The site contributes to the character of the Oaksey Conservation Area and close to Listed Buildings (grade II* and grade II). Development of the site is

SHLAA ref	Site Name						
3128	Wick Road, Oaksey						
	likely to involve the setting of these heritage assets and harm their significance of these assets. The scope to address adverse effects is restricted by the need to retain the landscape character of the area (see below). Likely harm, though possibly less than substantial, nonetheless requires a convincing and compelling justification. Addressing, heritage impacts would be likely to substantial reduce the dwelling capacity of the site.						
	BIODIVERSITY						
	The site contains hedgerows (UK BAP Priority Habitat) which form wildlife corridors that contribute to connectivity in the wider landscape. Where possible these features should be protected and, where possible, enhanced.						
Accessibility	The site is in reasonable proximity to village services and facilities, at an accessible distance in terms of walking and cycling. However some sections lack a footway, as does existing housing on this lane. Improvements would be necessary, including utilising, extending and upgrading PRoW OAKS1 on the western edge of the site to the village centre to provide an alternative safe walking route would need to be investigated.						
	Land ownership and existing carriageway width restrictions would render the delivery of an effective and safe vehicular access/egress off Wick Road and footways difficult to achieve. Moreover, the junction with Wick Road and The Street is currently constrained. In overall terms, the existing highway appears to be too constrained to accept development unless delivered via the acquisition of third party land.						
Overall suitability	The overall site capacity would need to be substantially reduced in order to preserve the significance of the conservation area. Moreover, development of the site would likely affect listed buildings and their setting. Dwelling capacity would be substantially reduced by mitigation measures reducing the benefits of development. The site could accommodate approximately 7 dwellings. Development of the site to address highway access would be contingent upon securing third party land. Even then, the feasibility of a safe means of access would be likely to be uncertain.						
Step 2							
Fit with area strategy	The area vision refers to modest levels of development to meet local housing need and to support rural services and local employment opportunities at large villages in the area. If this site were allocated for development, it would not achieve this aim to any satisfactory extent. Therefore, a site capacity of approximately 7 dwellings would only marginally contribute towards meeting the indicative housing requirements for the area.						
	The WCS points to the need to avoid development that might harm the special qualities of the Cotswolds AONB and this site is outside that designation.						
	There is a neighbourhood plan being produced for the village which intends to allocate some land for modest levels of development. It is considered that this would be the most appropriate route for bringing forward local growth at the village.						

SHLAA ref	Site Name			
3128	Wick Road, Oaksey			
Step 3				
Large Village site fit with Core Policy 1	In comparison to other large villages within the community area, Oaksey has received the second lowest amount of growth over the Plan period to date. Ashton Keynes, Great Somerford and Sherston have experienced significantly more growth. There is some capacity in the village primary school capable of accommodating needs arising from the development of this site. The Oaksey Parish Neighbourhood Plan Area was designated in April 2016. Whilst there is no current local housing needs survey covering the village, it is understood that work is progressing and the steering group are looking to allocate small-scale redevelopment sites within the village to bolster anticipated infill/windfall developments in the near future.			
Step 4				
Summary				

Conclusion - selection of preferred sites

Table G.5 Conclusion - selection of preferred sites

Step 5

Fit with spatial strategy

In comparison to other large villages within the community area, Crudwell has received the lowest amount of growth over the Plan period to date. Ashton Keynes, Great Somerford and Sherston have experienced significantly more growth.

The residual requirement for housing in the area of search (Malmesbury Community Area Remainder) is 70 dwellings. All of the large villages except Crudwell are developing neighbourhood plans. Oaksey and Crudwell are the two large villages that have yet to make significant progress on their neighbourhood plan, and for Crudwell the process appears to have stalled at the time of writing.

There is one site at each of these large villages, each of which is deemed to be 'more sustainable' than others assessed.

However, the site at Oaksey has considerable issues which would be problematic to address. As such, there is no merit in allocating the site for development within this Plan period.

Whilst a development comprising an additional 40 dwellings at Crudwell would represent relatively significant growth, it would nonetheless positively contribute towards meeting the indicative housing requirement for the Community Area remainder. It would also provide wider benefits for the local community by scope to provide for affordable housing and by supporting the expansion of the local primary school.

Selection of preferred sites

There is only one site which is considered to be suitable within the Malmesbury Community Area Remainder, at Crudwell. The allocation of this site would broadly align with the Area Strategy and reflect growth rates at the other large villages within the Community Area. Further assessments would be required in order to support any subsequent planning application covering a range of disciplines as outlined for other proposed allocations (e.g. ecological, drainage, landscape) However, in overall terms, the evidence gathered to date indicates that all adverse impacts can be appropriately mitigated.

Preferred sites

The following site is considered to be achievable and deliverable site was identified for allocation at Crudwell in the Malmesbury Community Area Remainder:

Table G.6

Site name	Approximate dwelling capacity	
Ridgeway Farm	40	

Malmesbury Community Area Topic Paper - Cabinet version